

FLOODPLAIN MAPPING ACTIVITIES IN THE CEDAR RIVER BASIN

WETLANDS, WILDLIFE HABITAT, AND FLOOD HAZARDS IN THE CEDAR RIVER BASIN

CEDAR FALLS, IOWA

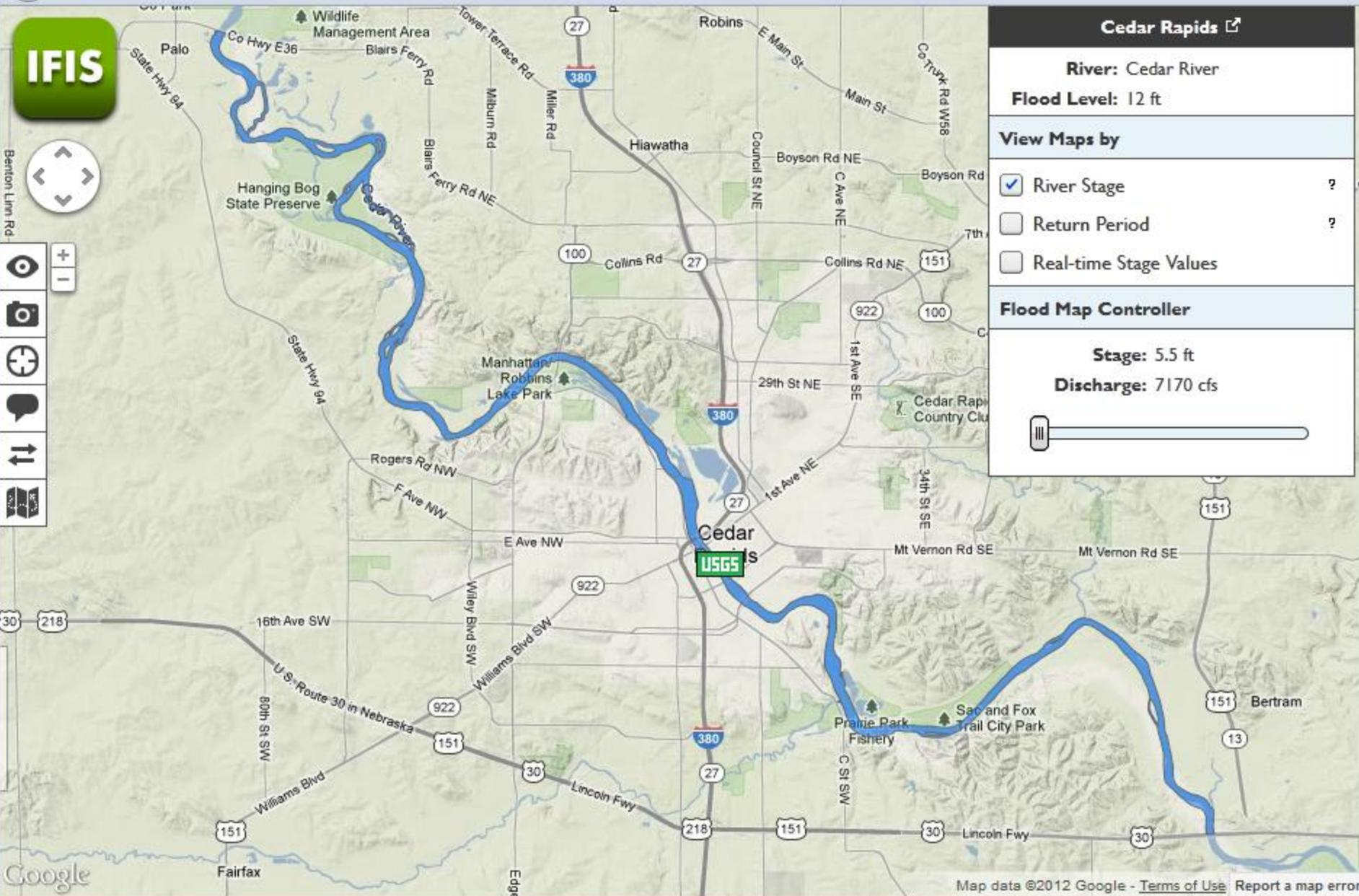
MAY 16, 2012



Community Floodplain Map Libraries



Map navigation controls including a compass, zoom in (+) and zoom out (-) buttons, a full-screen button, a speech bubble icon, and a street view pegman icon.



Cedar Rapids

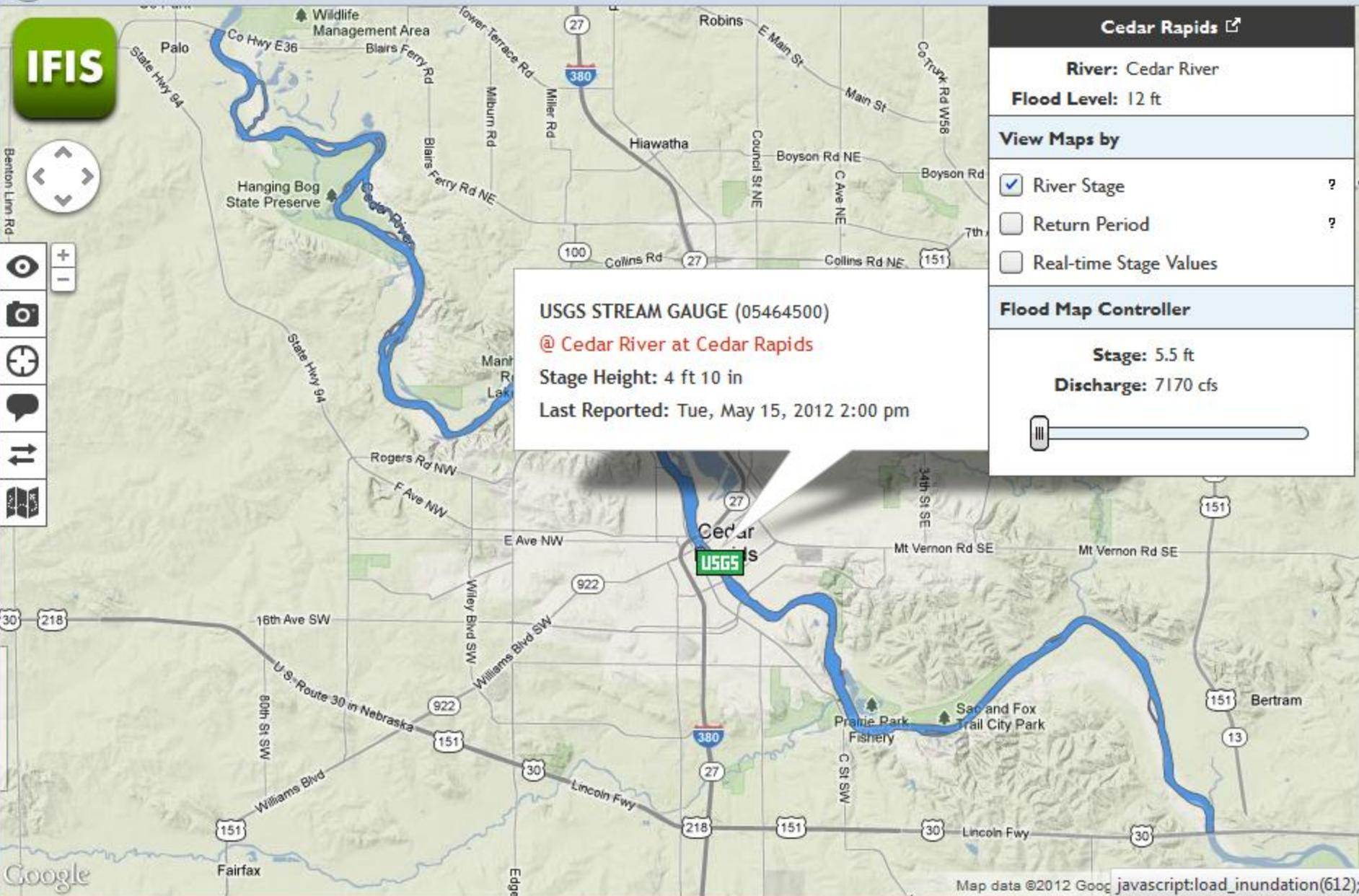
River: Cedar River
Flood Level: 12 ft

View Maps by

- River Stage
- Return Period
- Real-time Stage Values

Flood Map Controller

Stage: 5.5 ft
Discharge: 7170 cfs



USGS STREAM GAUGE (05464500)
@ Cedar River at Cedar Rapids
 Stage Height: 4 ft 10 in
 Last Reported: Tue, May 15, 2012 2:00 pm

Cedar Rapids

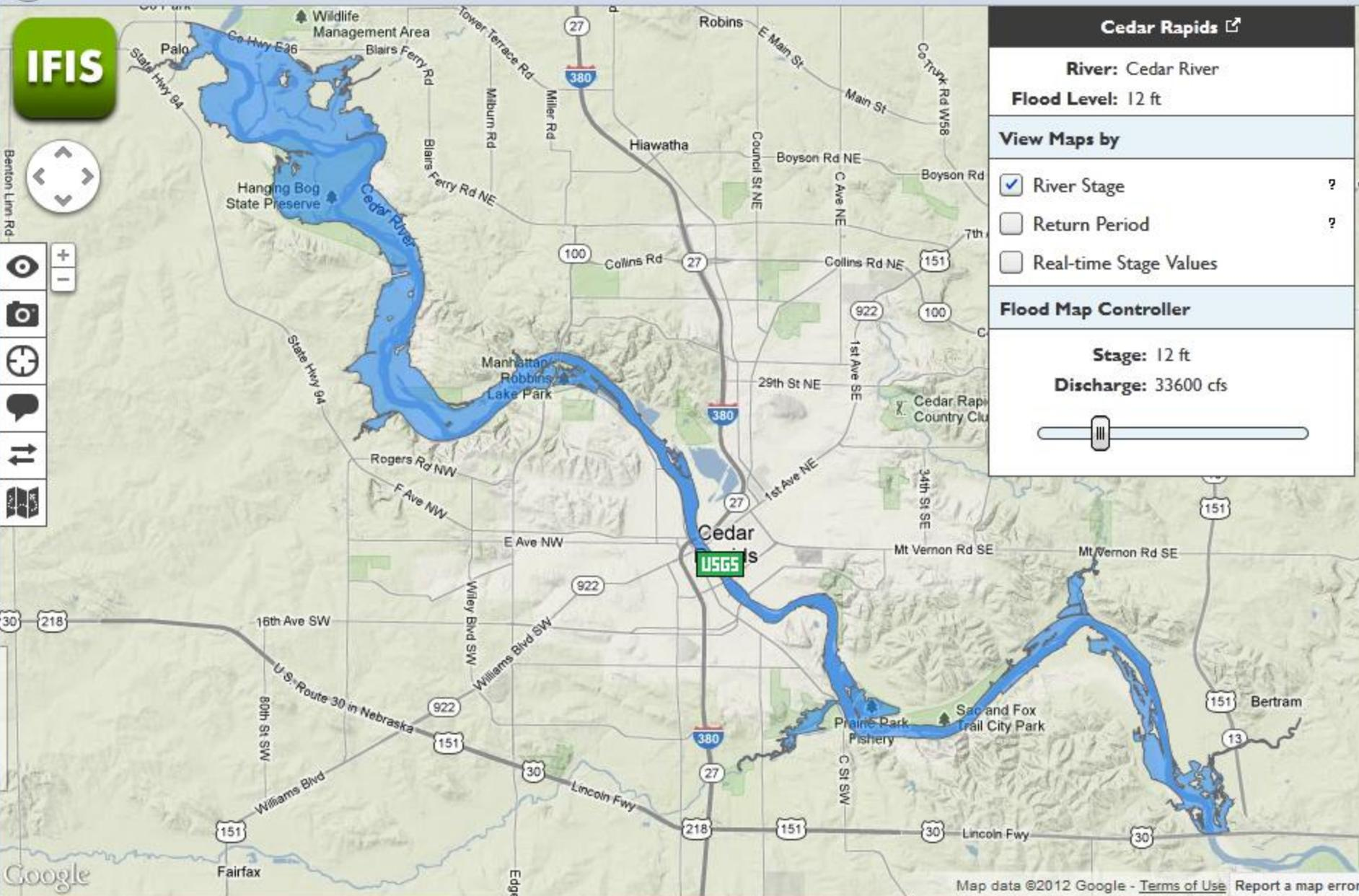
River: Cedar River
Flood Level: 12 ft

View Maps by

- River Stage
- Return Period
- Real-time Stage Values

Flood Map Controller

Stage: 5.5 ft
Discharge: 7170 cfs



Cedar Rapids

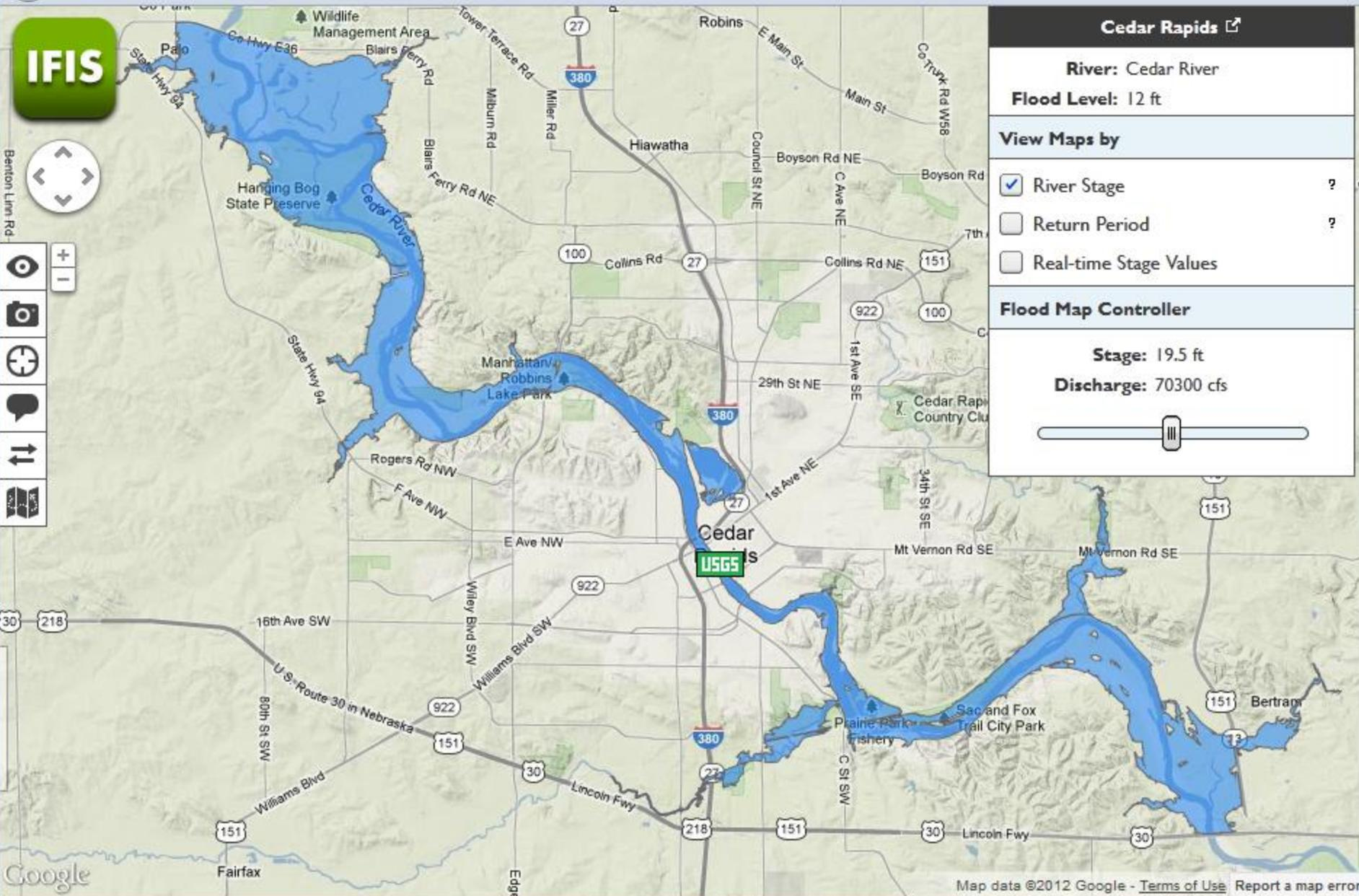
River: Cedar River
Flood Level: 12 ft

View Maps by

- River Stage
- Return Period
- Real-time Stage Values

Flood Map Controller

Stage: 12 ft
Discharge: 33600 cfs



Cedar Rapids

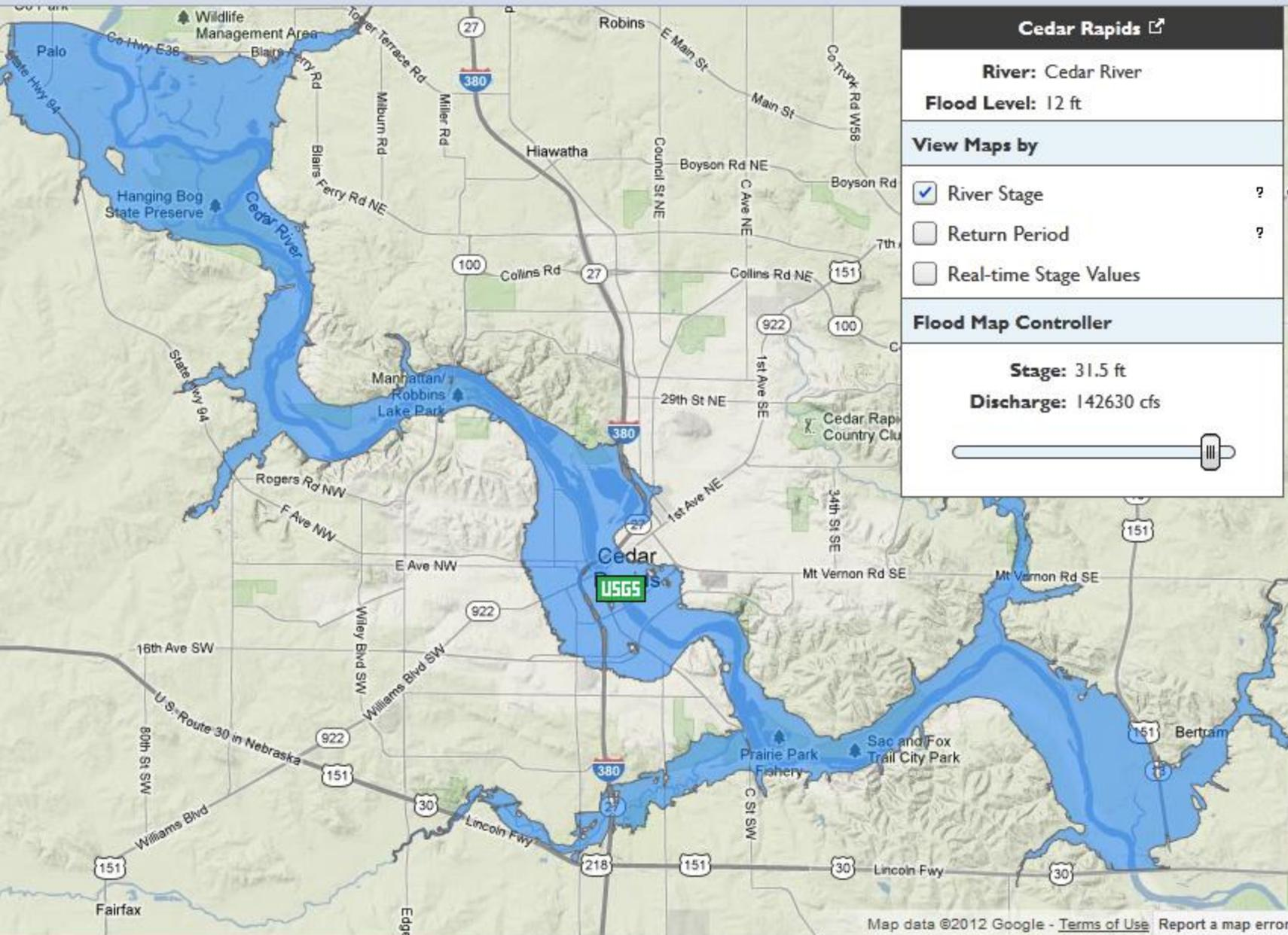
River: Cedar River
Flood Level: 12 ft

View Maps by

- River Stage
- Return Period
- Real-time Stage Values

Flood Map Controller

Stage: 19.5 ft
Discharge: 70300 cfs



Cedar Rapids

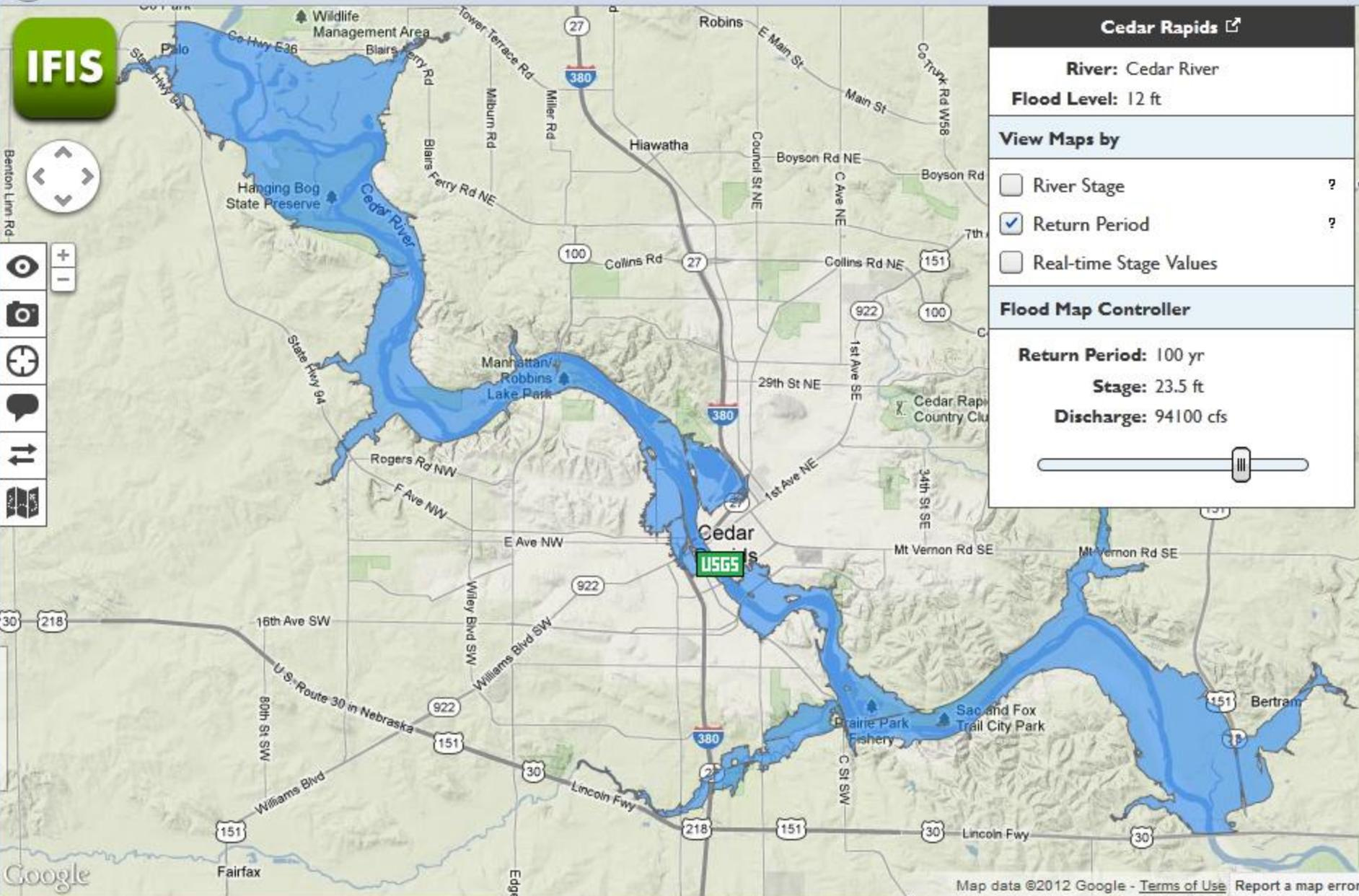
River: Cedar River
Flood Level: 12 ft

View Maps by

- River Stage
- Return Period
- Real-time Stage Values

Flood Map Controller

Stage: 31.5 ft
Discharge: 142630 cfs



Cedar Rapids

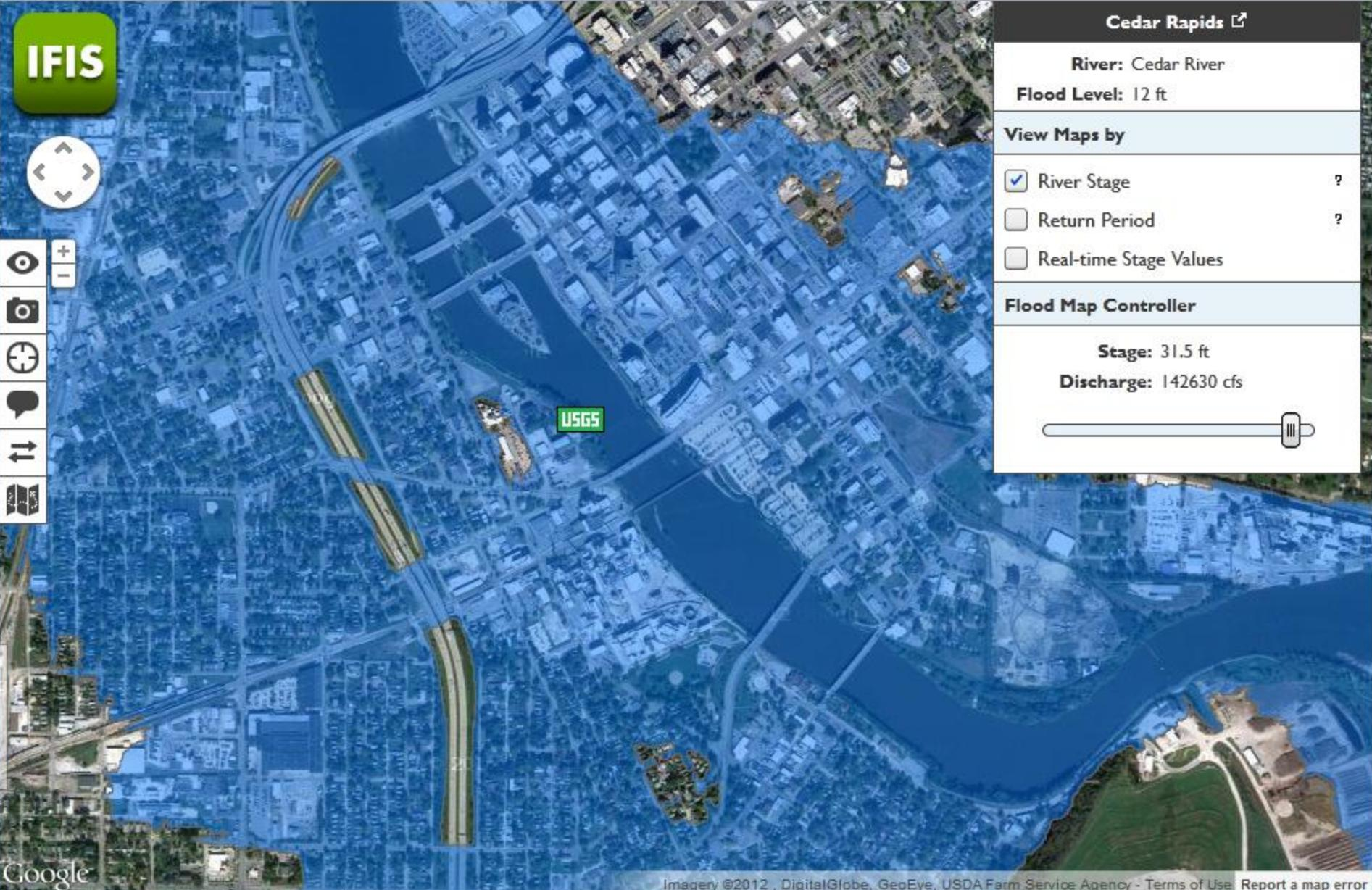
River: Cedar River
 Flood Level: 12 ft

View Maps by

River Stage
 Return Period
 Real-time Stage Values

Flood Map Controller

Return Period: 100 yr
 Stage: 23.5 ft
 Discharge: 94100 cfs



Cedar Rapids

River: Cedar River

Flood Level: 12 ft

View Maps by

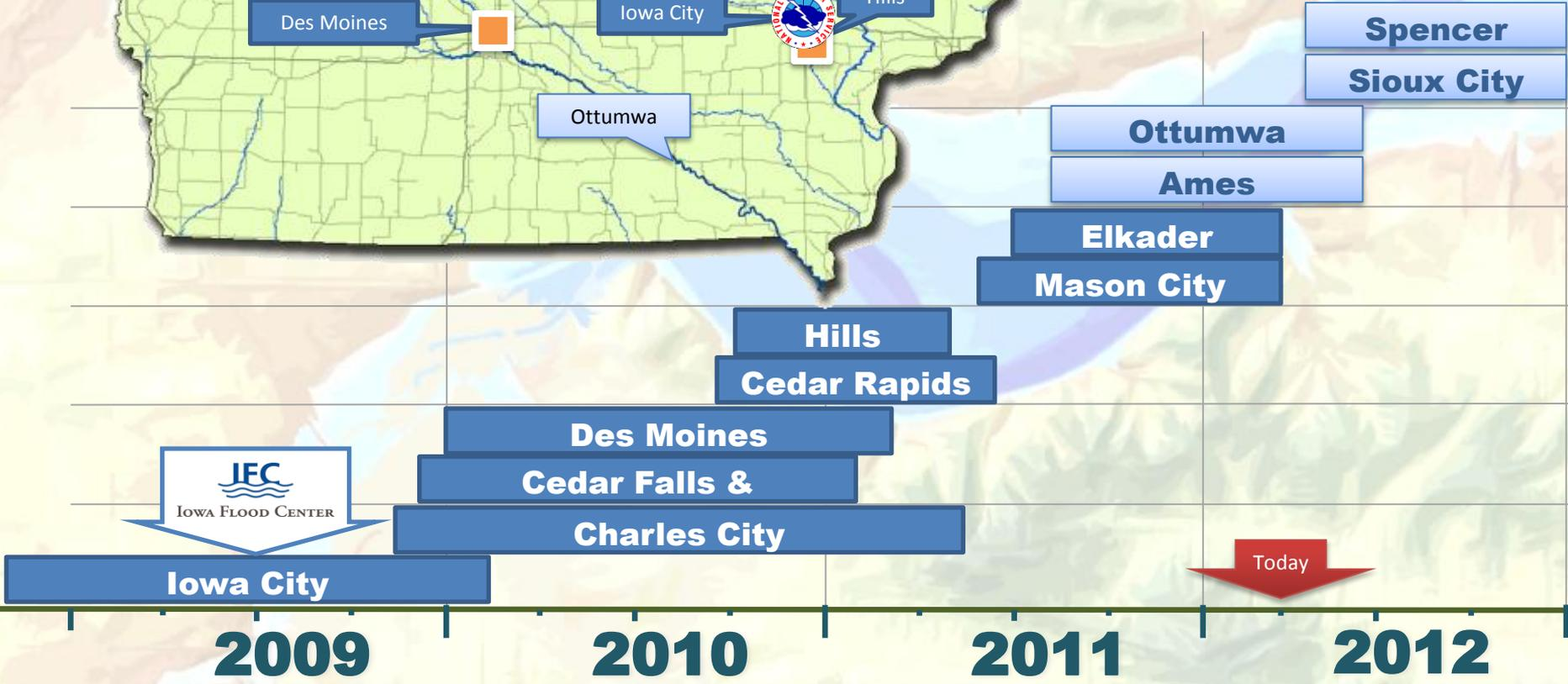
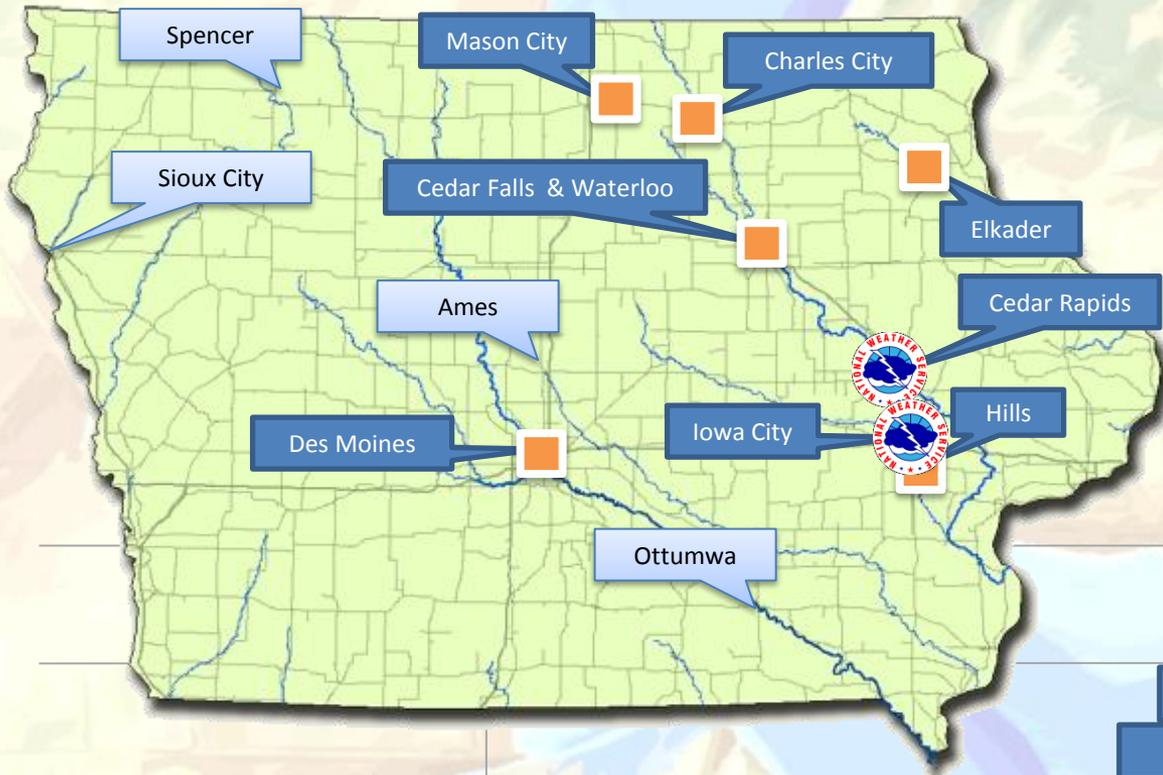
- River Stage ?
- Return Period ?
- Real-time Stage Values

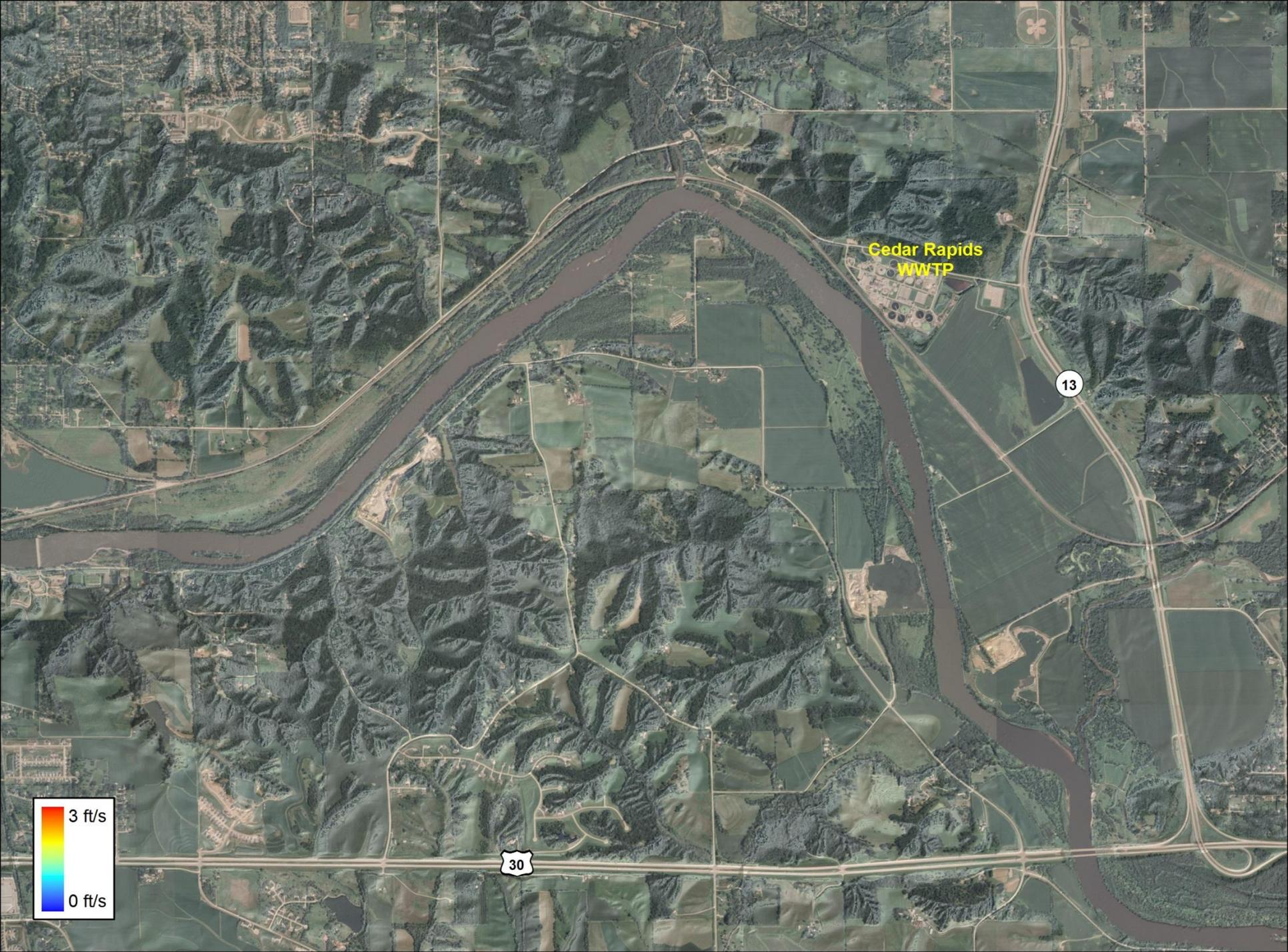
Flood Map Controller

Stage: 31.5 ft

Discharge: 142630 cfs



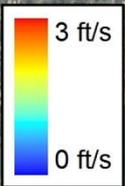


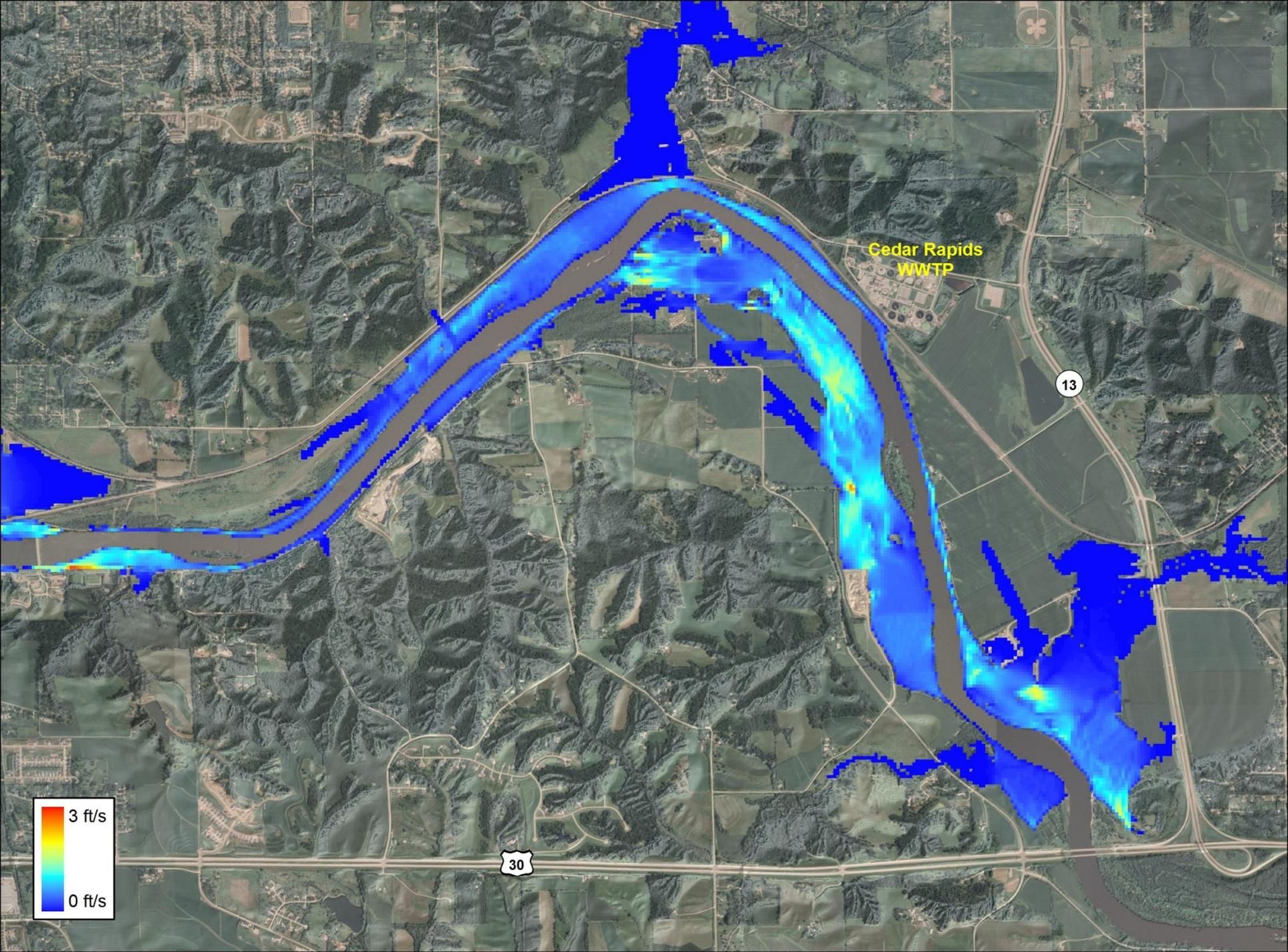


Cedar Rapids
WWTP

13

30

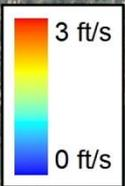


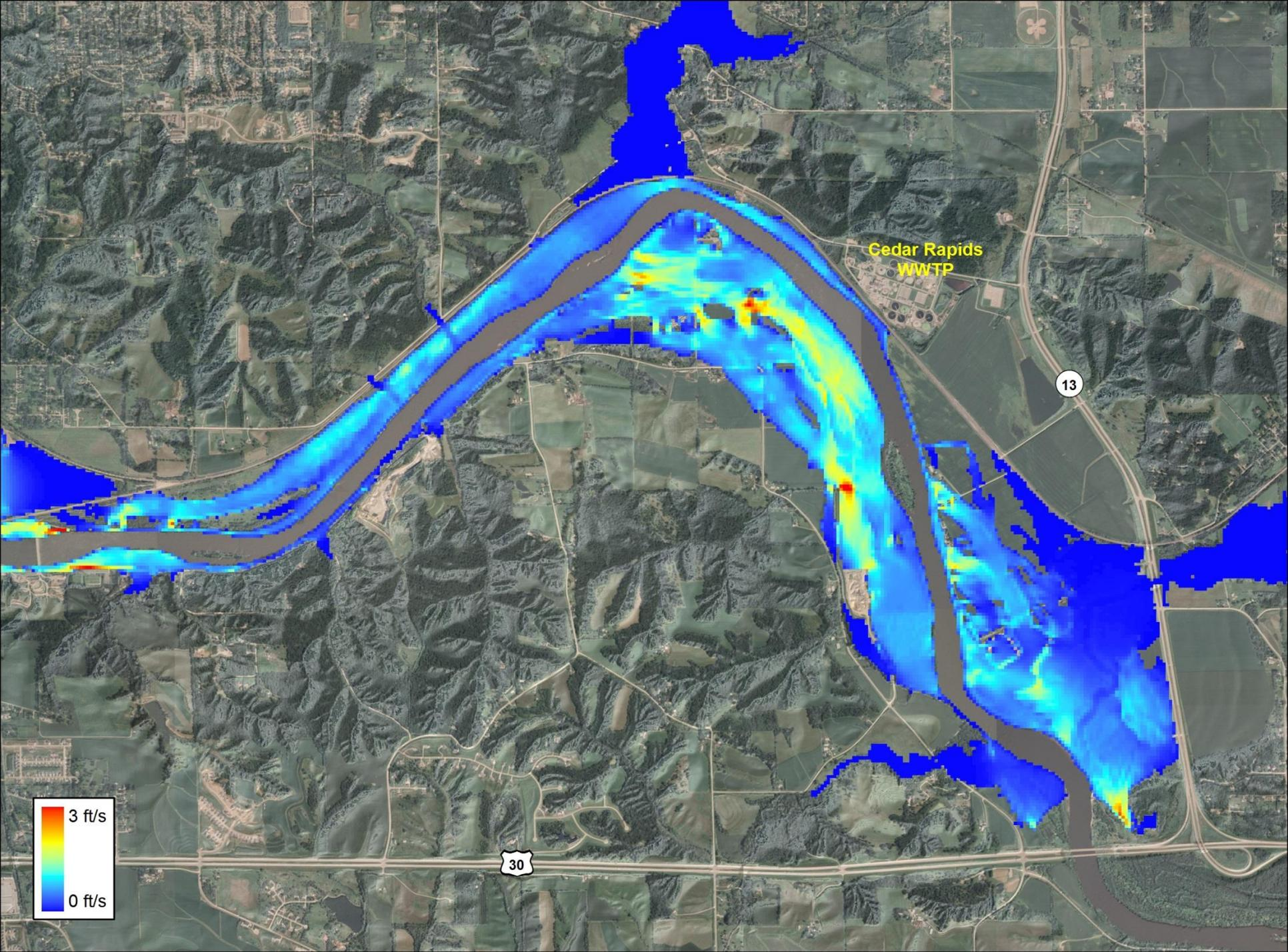


Cedar Rapids
WWTP

13

30

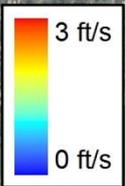


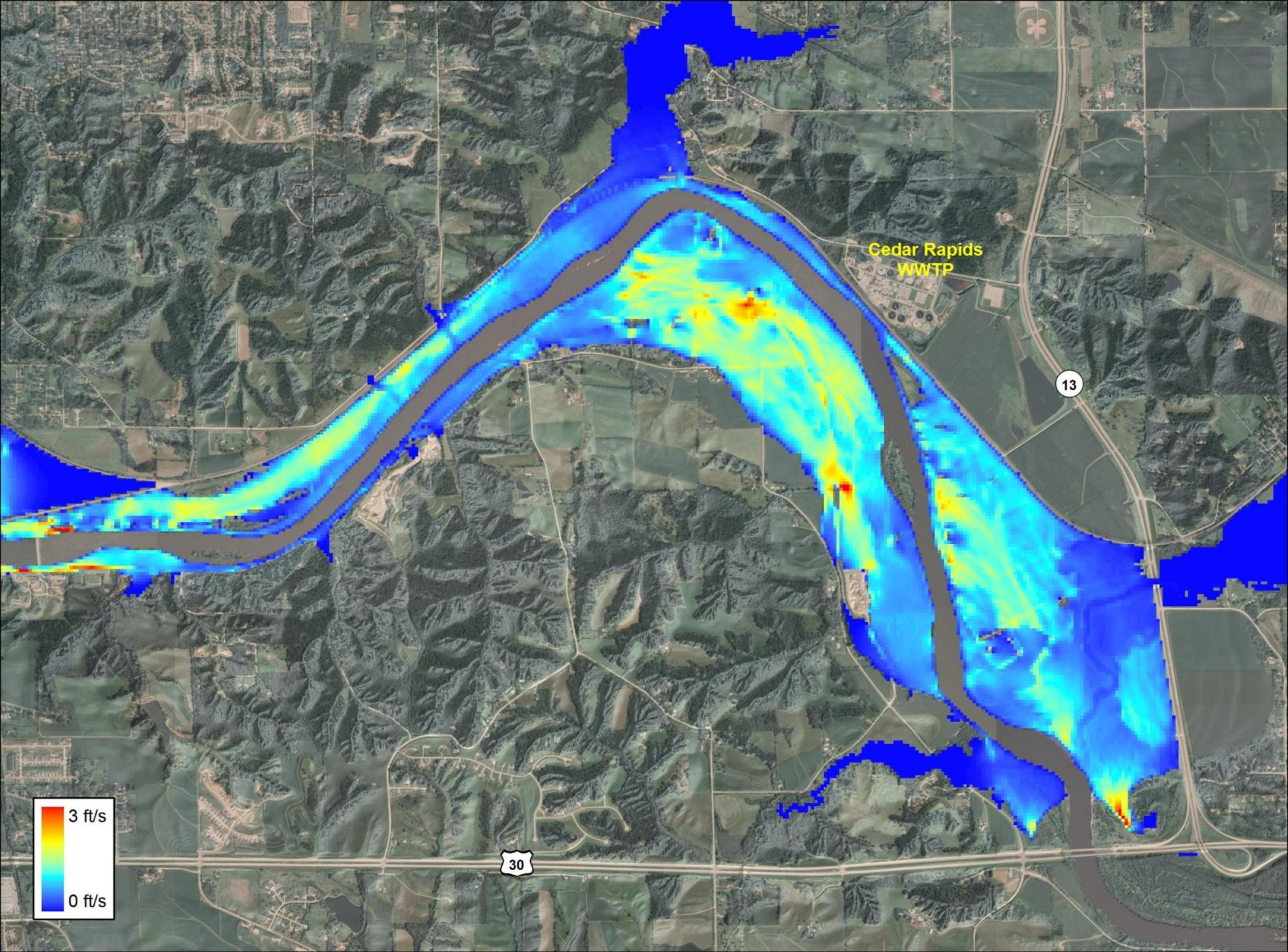


Cedar Rapids
WWTP

13

30

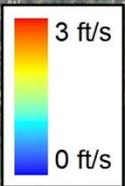


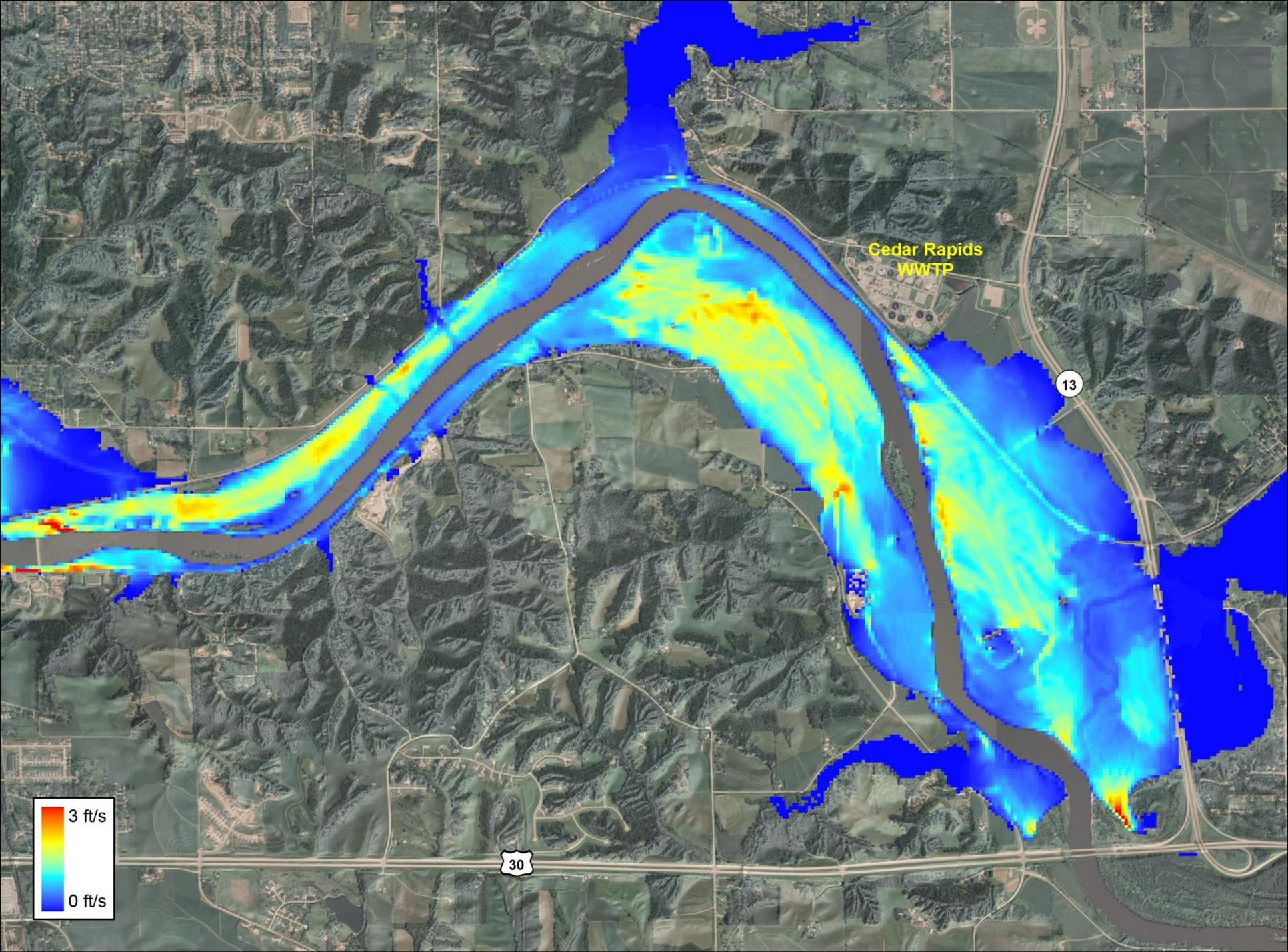


Cedar Rapids
WWTP

13

30

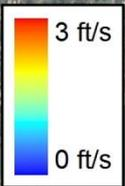


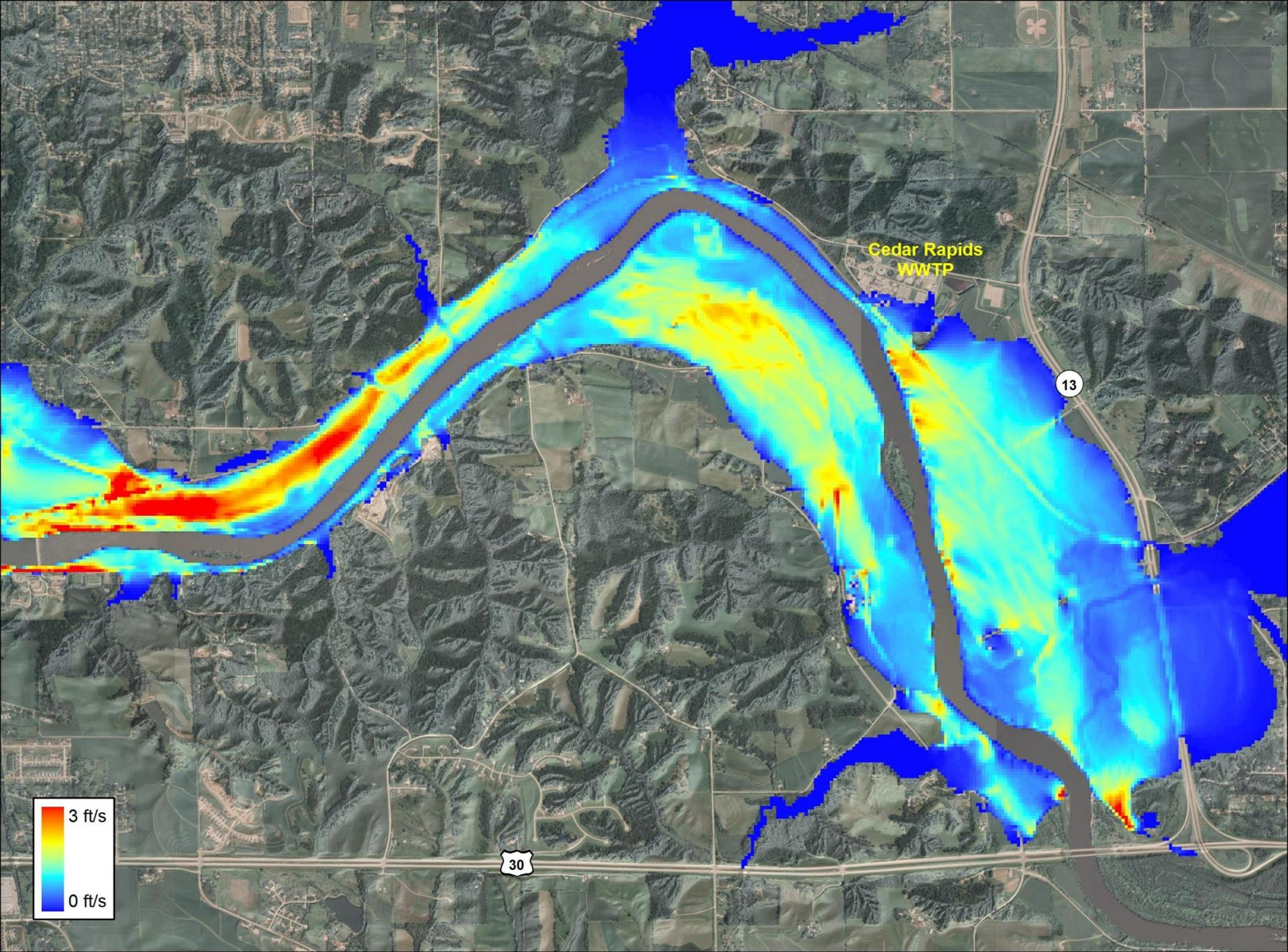


Cedar Rapids
WWTP

13

30

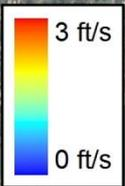


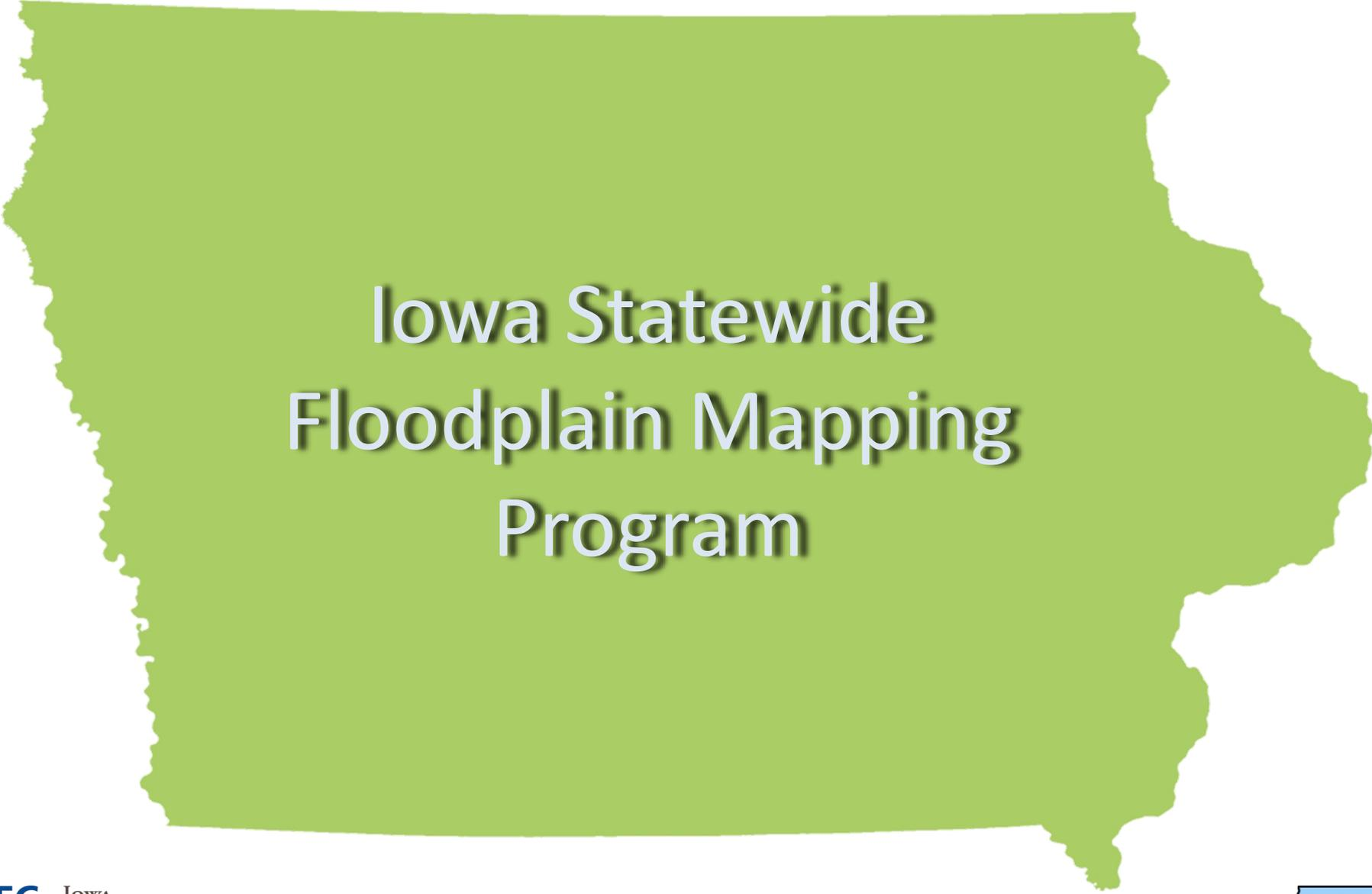


Gedar Rapids
WWTP

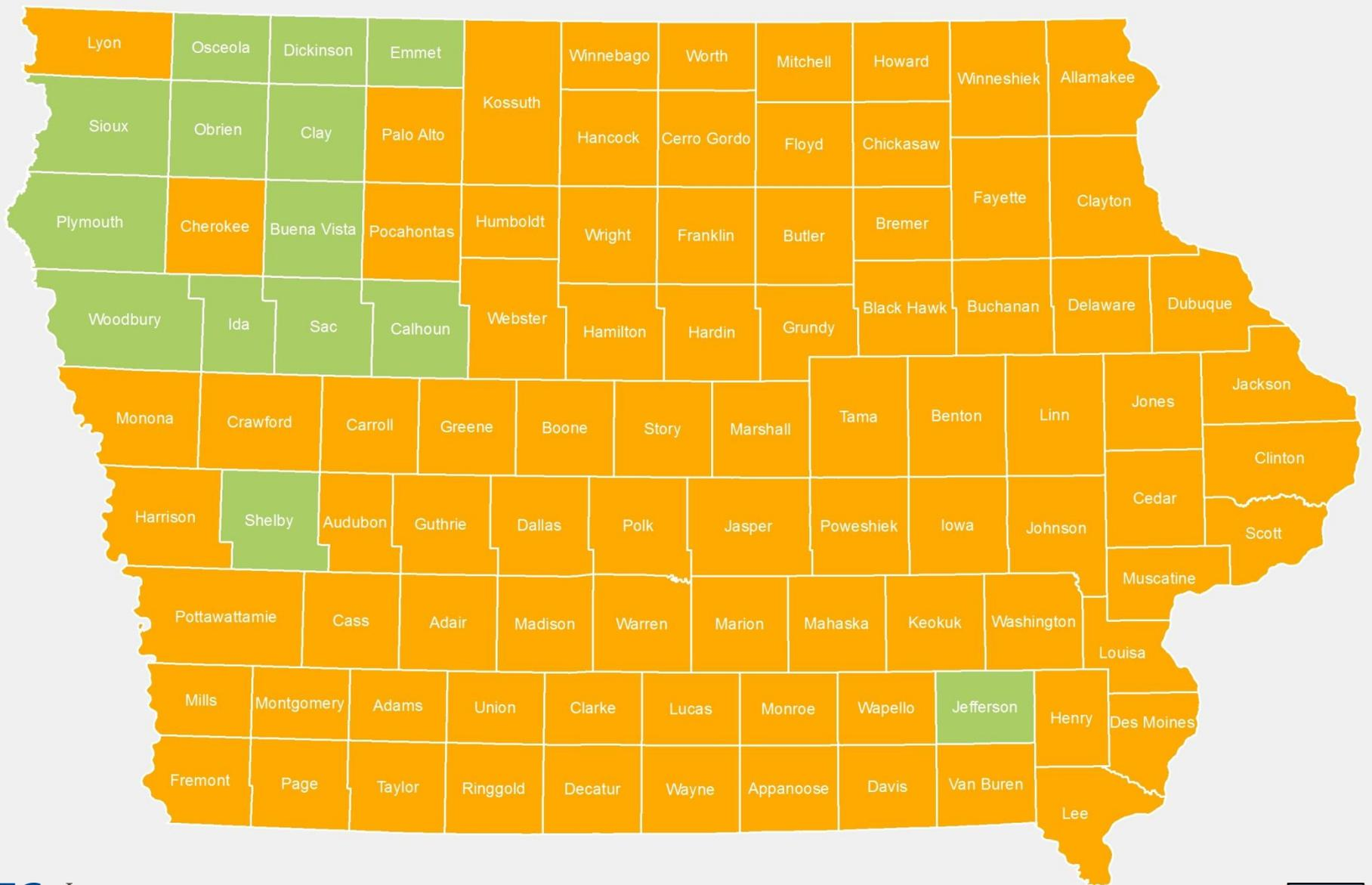
13

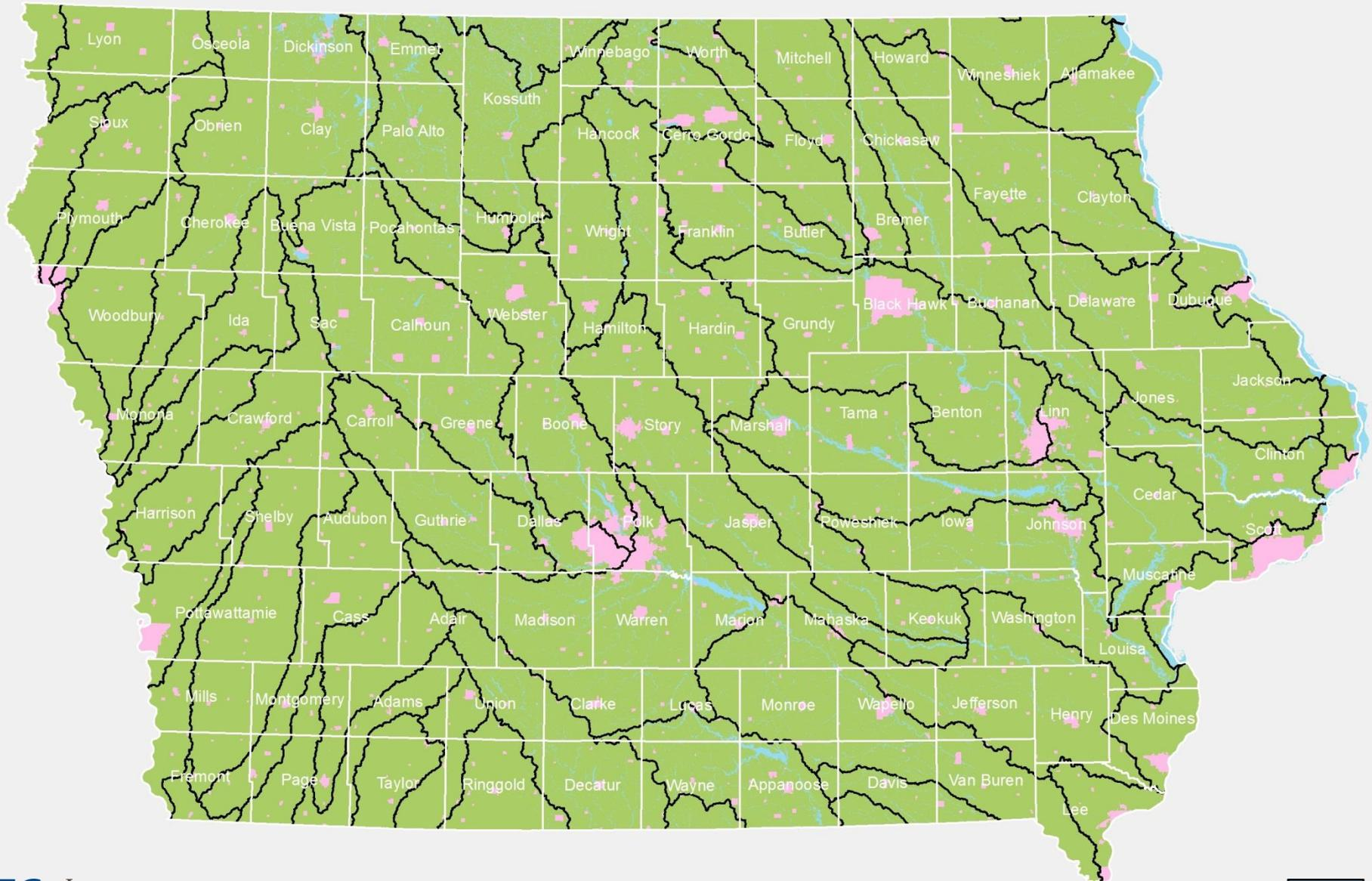
30

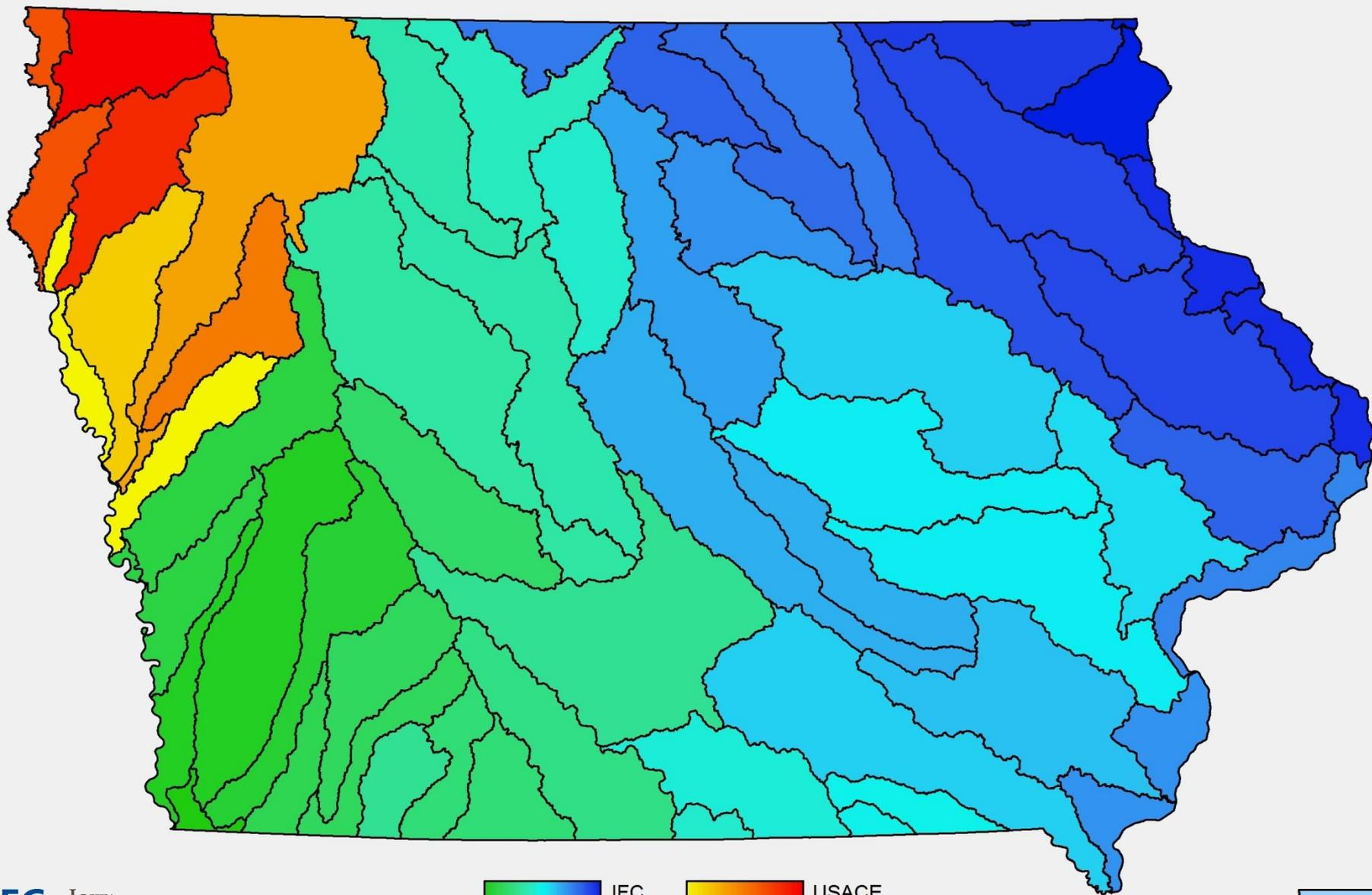


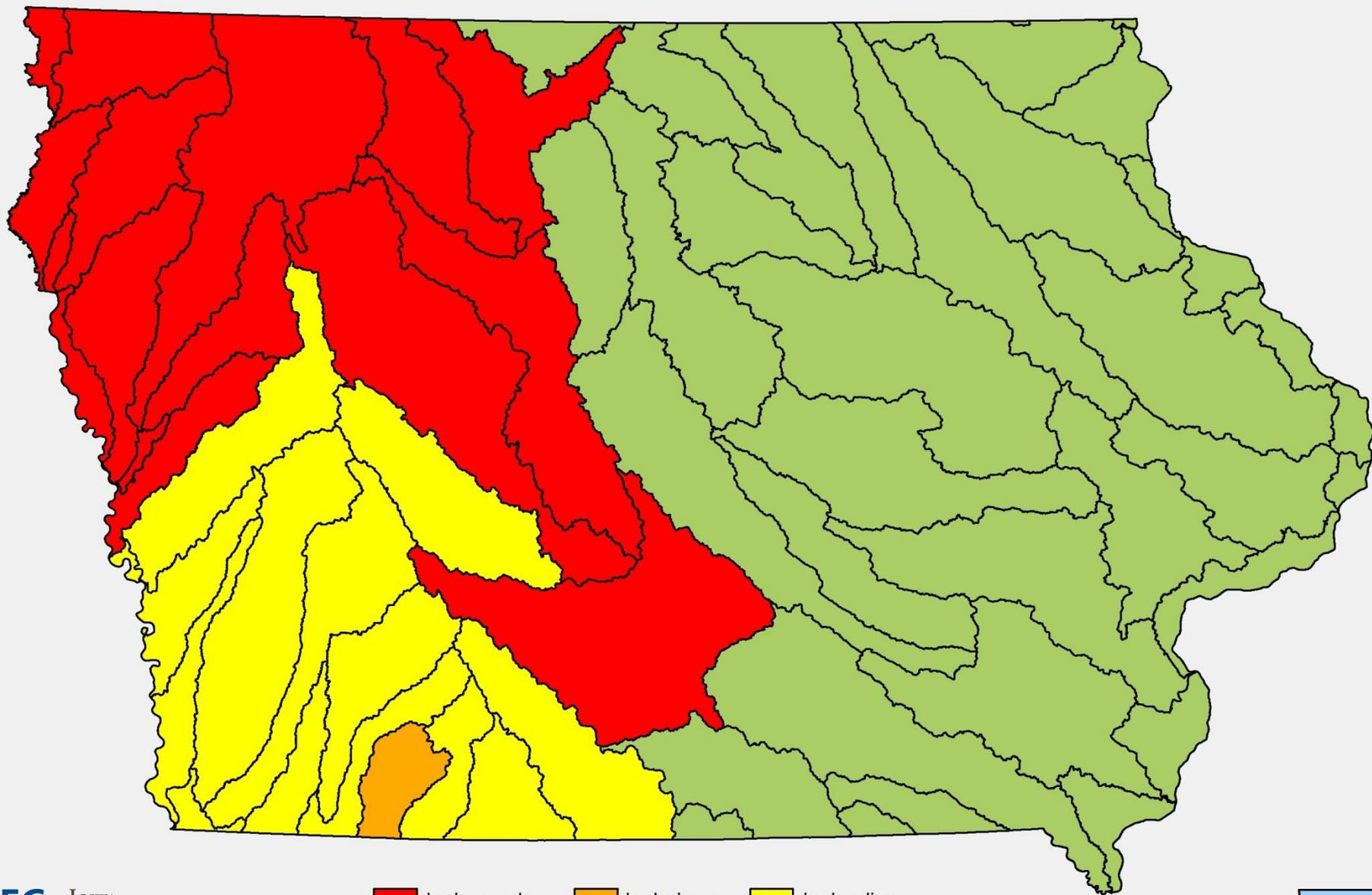


Iowa Statewide Floodplain Mapping Program









 hydrography  hydrology  hydraulics

www.iihr.uiowa.edu

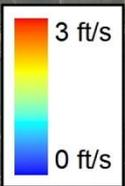
www.iowafloodcenter.org

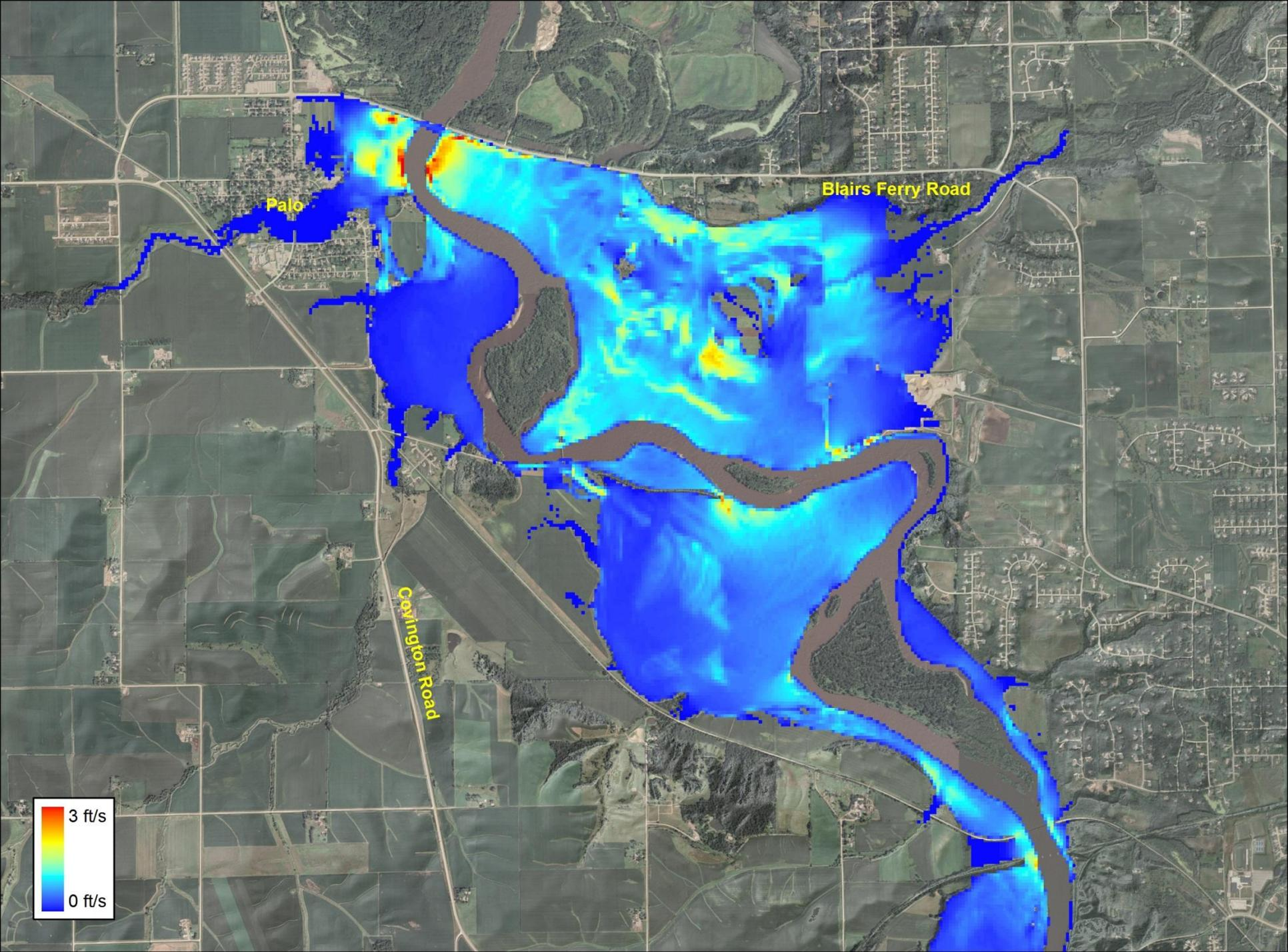


Palo

Blairs Ferry Road

Coxington Road

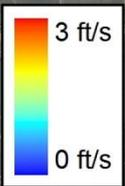


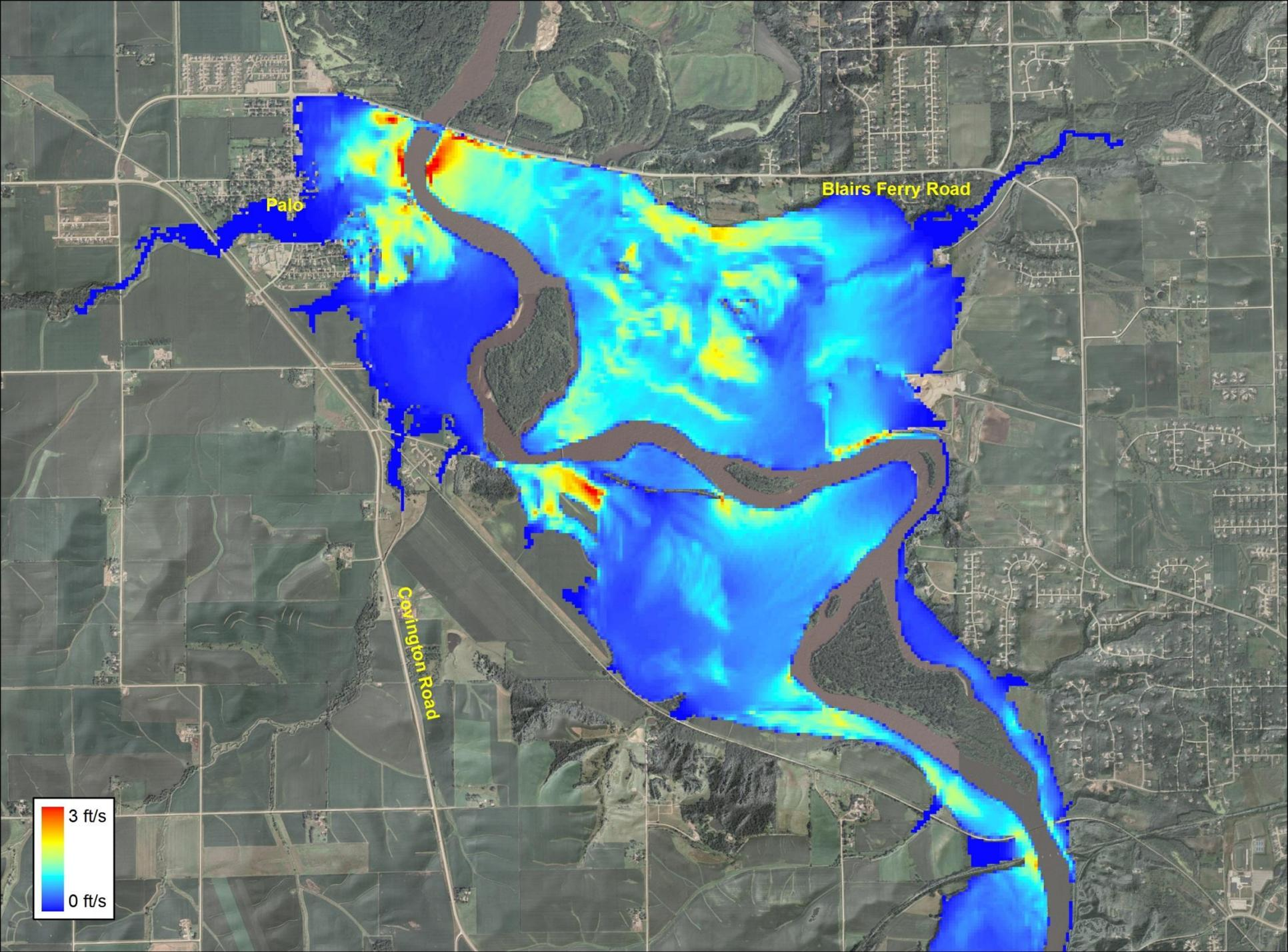


Palo

Blairs Ferry Road

Coxington Road

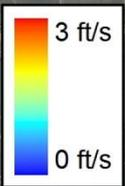


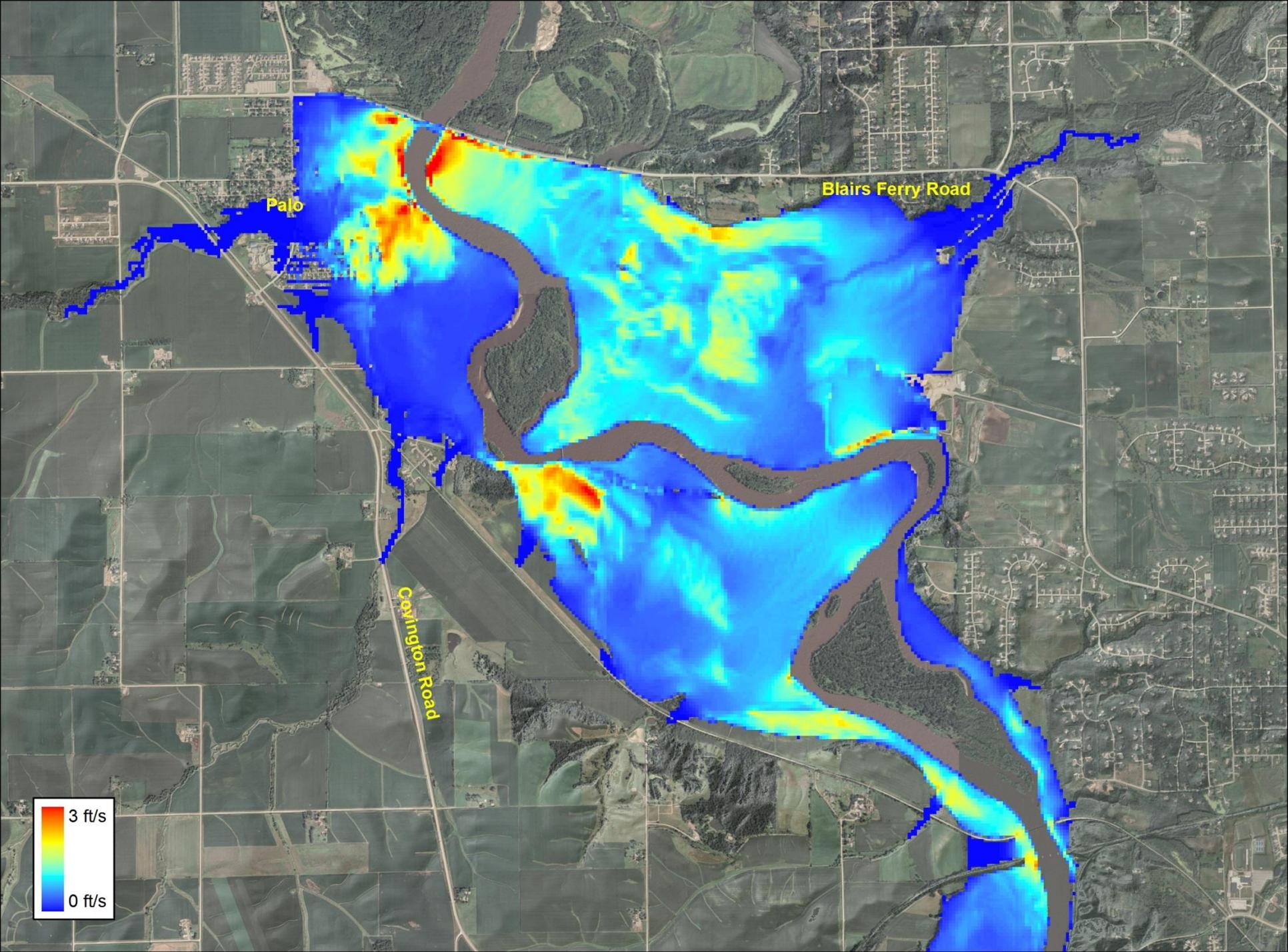


Palo

Blairs Ferry Road

Carington Road

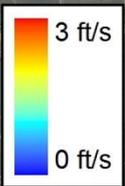


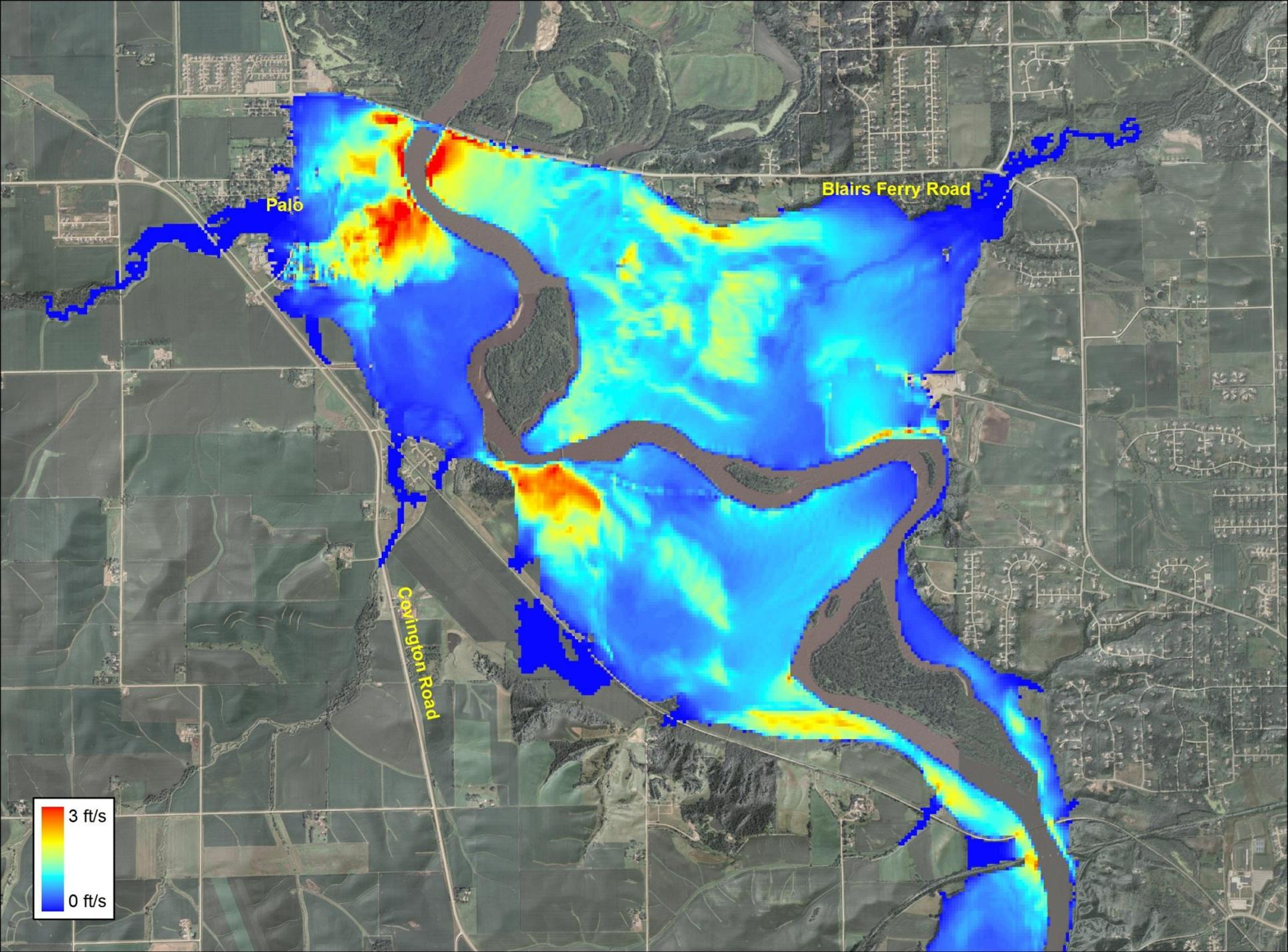


Palo

Blairs Ferry Road

Carington Road

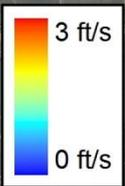


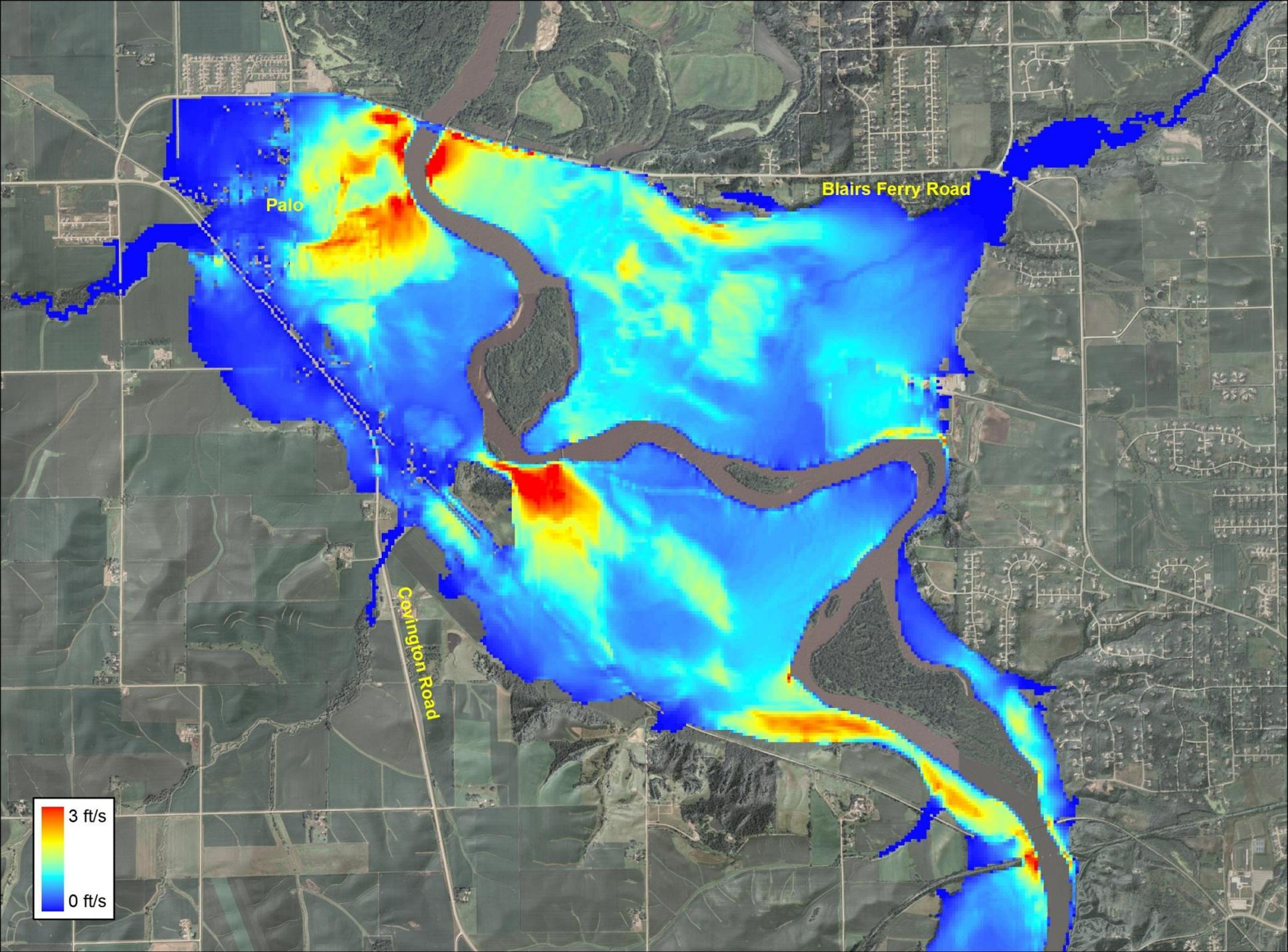


Paló

Blairs Ferry Road

Carington Road





Palo

Blairs Ferry Road

Carington Road

