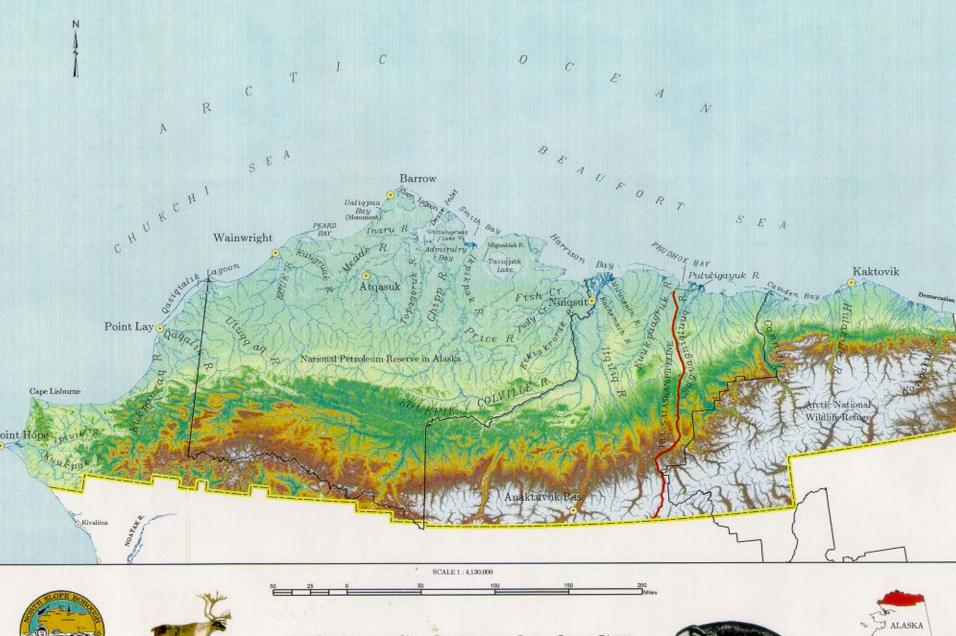
## OBSERVATIONS ON CLIMATE CHANGE NEAR BARROW ALASKA: AN INUPIAT PERSPECTIVE

# Eugene Brower Barrow, Alaska 2009








#### NORTH SLOPE BOROUGH





The North Slope Borough encompass





### **Discussion topics:**


- Introduction to Inupiat Society
- ·Storms
- Sea ice
- Bears and Walrus
- Whaling
- •Caribou
- •Ice Cellars
- •Invasive Species
- Offshore oil and gas
- Traditional Knowledge and science
- Adaptation & Policy

# FALL STORMS















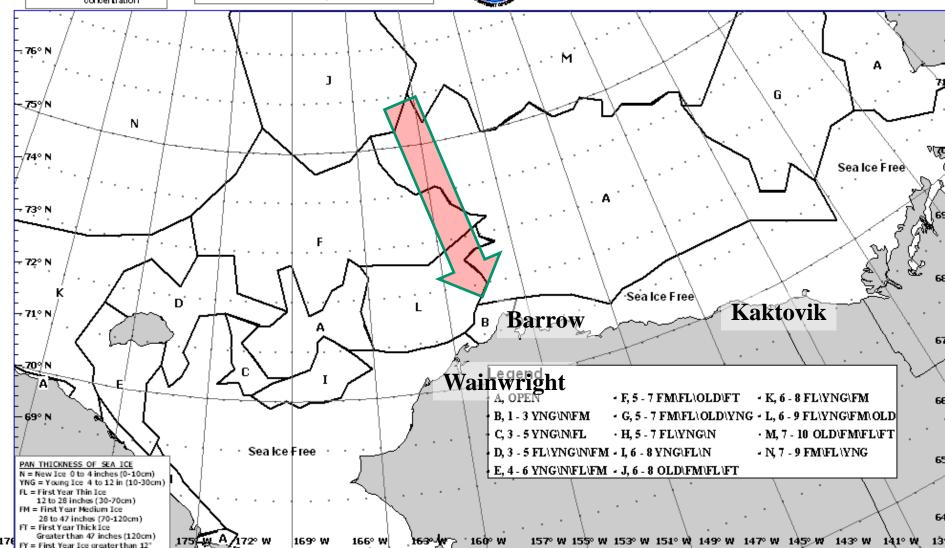
lee Edge
ES7 = Estimated lee Edge
W/= Shorefast lee or Beach lee
5 - 7 = ice concentration in tenths
Open Water = less than 1/10th ice
concentration

OLD = Multi-year Ice

ALASKA SEA ICE ANALYSIS NATIONAL WEATHER SERVICE ANCHORAGE, ALASKA



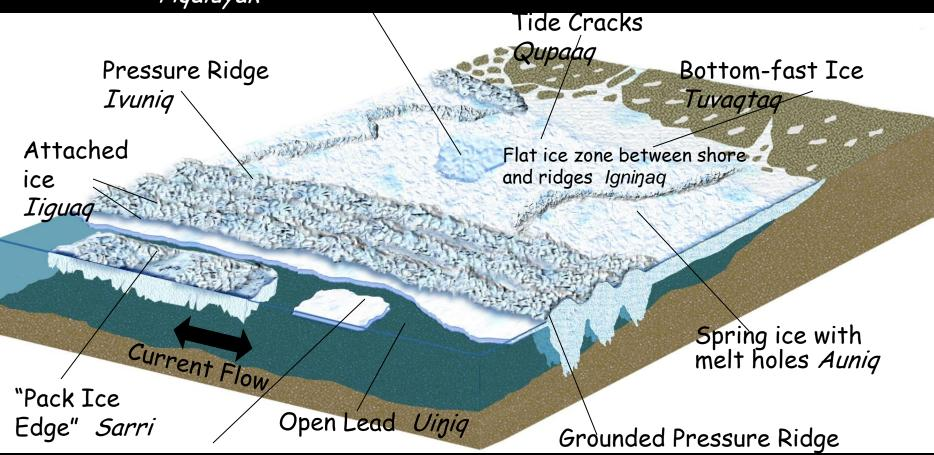
ISSUED: Friday 01 August 2008 CONFIDENCE: Moderate



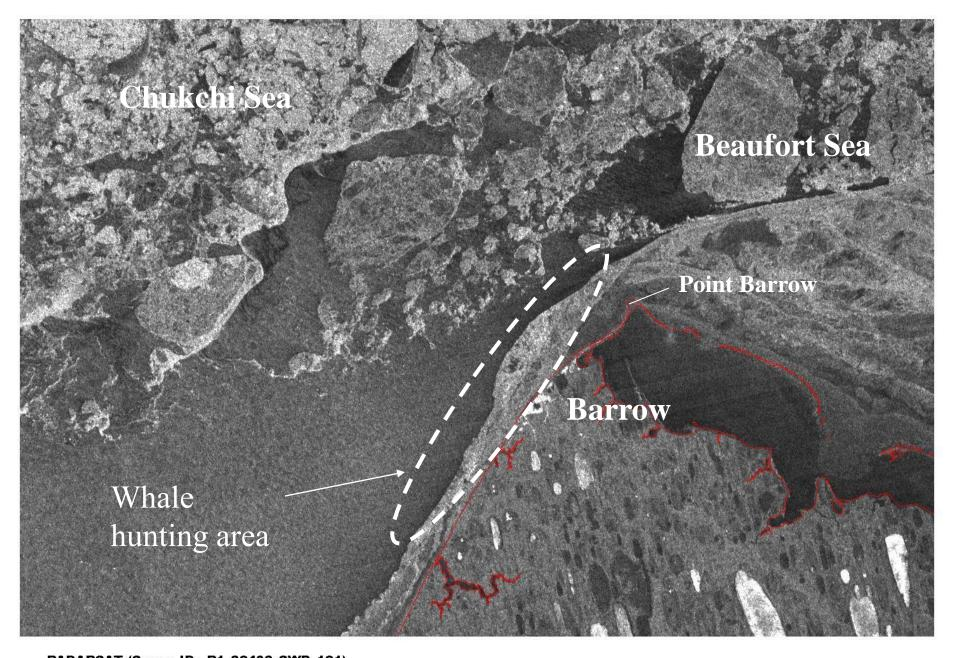


### Shorefast ice or Tuvaq

Salt-free Multiyear sea ice *Piqaluyak* 



Young Ice sikuliag



RADARSAT (Scene ID: R1\_28492\_SWB\_181)
20 April 2001, 03:59:28 (GMT)
Georeferenced to UTM Zone 4 Coast line shown in red
RADARSAT ScanSAR © Canadian Space Agency (2000)





## Ivu



— Ice Edge

EST = Estimated Ice Edge

## = Shorefast Ice or Beach Ice

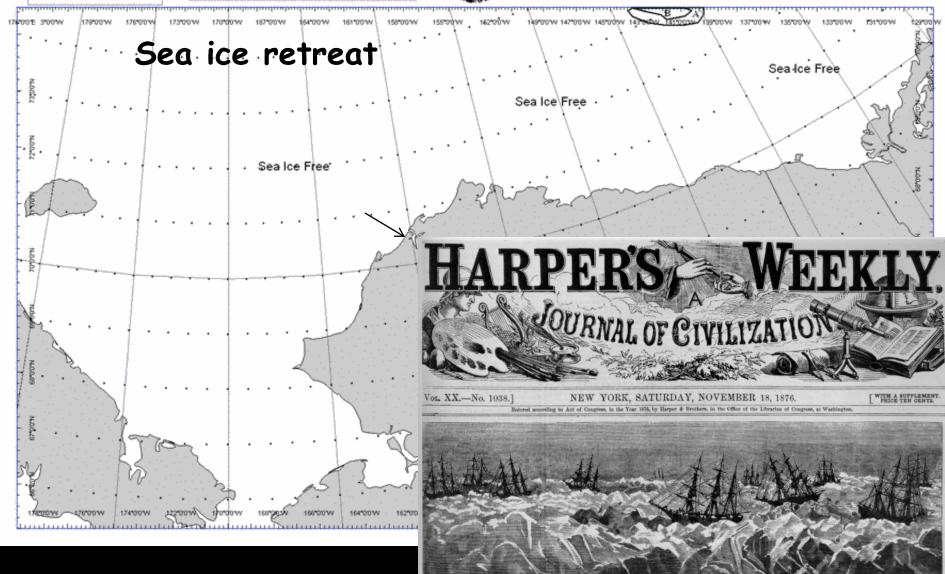
5 - 7 = Ice concentration in tenths

Open Water = Iess than 1/10th Ice

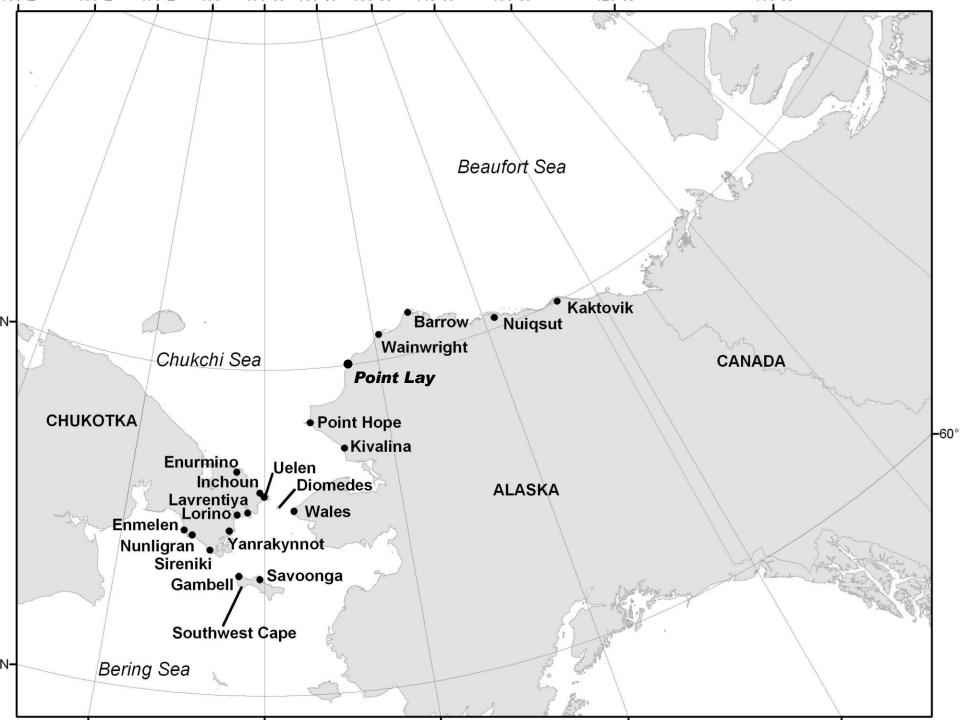
ALASKA SEA ICE ANALYSIS NATIONAL WEATHER SERVICE ANCHORAGE, ALASKA



ISSUED: Monday 24 September 2007 CONFIDENCE: Moderate





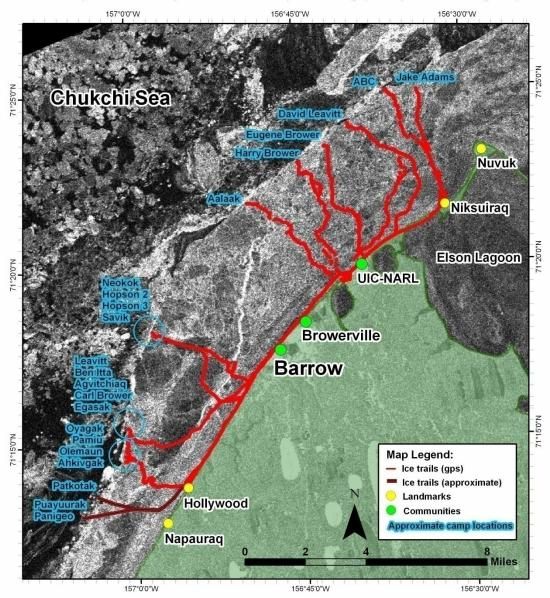






#### Spring 2007 Ice Trails - Barrow, Alaska

Produced by M.L. Druckenmiller (Univ. of Alaska Fairbanks) and J.C. George (NSB Dept. of Wildlife Management)



#### Satellite image date: April 21, 2007

Provided By: C.E. Tweedie, A.G. Gaylord, P.J. Webber, 2003. Barrow Area Information Database - Internet Map Server (BAID-IMS). El Paso, Texas USA: Digital Media. http://www.baidims.org SAR data are made available to BAID-IMS through an agreement with the Alaska Satellite Facility and the European Space Agency. ERS-2 @ European Space Agency.
















Photo ® Bill He



Photo ® Bill

# Whaling Footage



Photo: Galen Rowell



















Bill Hess



New Records: red salmon, humpback whales, Hawk's, etc.



















The 2002 "situation"

Photo: Howie Garber

## Caribou











## Offshore Oil and Gas














Kivgiq 2001













## Arctic Tourism and Shipping





## Quyanakpuk!