

### Delaware

#### Karen A. Bennett

- Program Manager
- Natural Heritage, Endangered Species, Private Lands Programs
- Division of Fish and Wildlife, Department of Natural Resources and Environmental Control (DNREC)
- Supervised development of Wildlife Action Plan (Olin Allen, WAP Coordinator)

#### Ron Vickers

- Manager
- Land Preservation Office (Open Space, Natural Areas, Nature Preserves)
- Division of Parks and Recreation, DNREC
- Supervised update of Open Space Maps (with Olin Allen)



## Delaware Quick Facts (2000)

- 1,250,000 acres; 2,000 sq miles
- Population 800,000
- Growth rate 8.9% (U.S. 6.4%)
- New Castle: 5%; Kent: 16%; Sussex: 15%)
- Pop'n Density 401/sq mi (79.6)
- 3 Counties
- 57 incorporated municipalities



## What's at Stake?

#### Delaware's native plants and animals are seriously imperiled

40% of native plants are rare or uncommon

More than 40% of animals are of conservation concern

#### Forest habitats are the most threatened type of natural habitat in Delaware

29% of the state is forested

20,000 acres of forest were lost between 1986-1999

4,500 acres of forest were lost in 2005 alone

54% of Delaware's native plants are forest-dependent species

40% of Delaware's rare bird species are forest-dependent species

#### Cost of services is greater than tax revenues

For every \$1.00 in tax revenue gained from residential development, we spend \$1.20 for services (roads, sewer, water, police, schools)



#### What's At Stake?

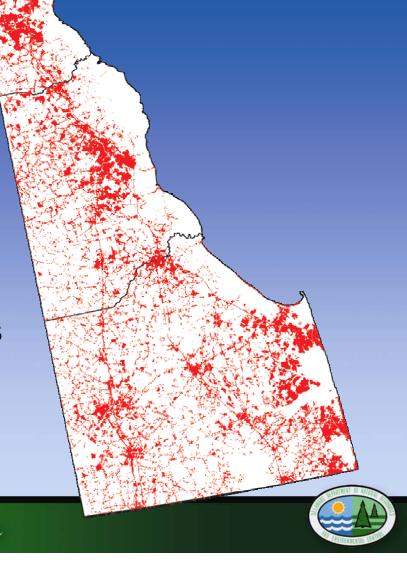
#### **DE Economy**

Agriculture	\$800 million/yr.
Outdoor Recreation (Fishing, Hunting, Wildlife Watching)	\$127 million/yr.
Timber	\$3-4 million/yr.
Tourism (DE State Parks)	5.9 million visitors/yr.

Failure to responsibly conserve Delaware's Open Spaces & Natural Places will negatively impact our economy.

## Developed Areas

- Delaware's development pattern is scattered across the landscape
- Development is occurring at a pace of approximately6,000 units per year
- As a consequence our forests, wetlands, recreational lands, and farms are disappearing



# Framework for Conserving Open Spaces & Natural Places

#### Natural Areas Preservation System (1978)

- Maintains inventory of best natural lands of scientific or educational value
- Created Natural Areas Advisory Council
- Highest level of protection for natural resources

#### The Land Protection Act (1990)

- Establishes a system for identifying "State Resource Areas" as valuable open space lands worth preserving
- Created Open Space Council
- Provides a framework for county land use requirements for protection of State Resource Areas



## Delaware's Open Space Overview

- Administered by Division of Parks and Recreation (DNREC)
- Protected 47,000 acres to date, primarily fee simple with few conservation easements
- Expended approx. \$225,000,000 to date
- \$9,000,000 available annually through realty transfer tax

## Delaware Open Space (cont'd)

- Biodiversity mandate:
  - "To protection and conserve the biological diversity of plants and animals and their habitat;"
- Power to Prioritize:
  - "Review and recommend....a ranking system to establish land acquisition or permanent protection priorities."

## Delaware Open Space (cont'd)

- Develop "State Resource Area" maps
  - Identify open space lands for protection
  - Natural, historic or other open space values
  - Update every 5 years (1990, 2006)
- Priority ranking system for acquisition
- Shall provide maps to Counties for Comp Land Use Planning

## Priority Ranking System

#### 20 attributes

- ✓ Plants
- ✓ Animals
- ✓ Tidal wetlands
- ✓ Nontidal wetlands
- √ Riparian habitat
- √ Water recharge
- ✓ Geologic
- ✓ Cultural/Historic
- √ Forest
- ✓ Natural communities

- ✓ Research science & educational
- ✓ Unusual conservation interest
- ✓ Proximity to state resource areas
- ✓ Proximity to existing rec./cultural lands
- ✓ Sufficiency to protect primary resources
- ✓ Public access
- √ Size of property
- ✓ Recreational development
- ✓ Passive recreation
- ✓ Water-based recreation



## Points assigned...

ATTRIBUTES	OUTSTANDING 6	SIGNIFICANT 4	AVERAGE 2	INSIGNIFIC ANT OR NO ANSWER 0	SOURCE/ DATE	COMMENT	POINTS
PLANTS (1)	SPECIES OF FEDERAL CONCERN	5 SPECIES OF STATE CONCERN	< 5 SPECIES OF STATE CONCERN				
ANIMALS (1)	SPECIES OF FEDERAL CONCERN	SPECIES OF STATE CONCERN S1	SPECIES OF STATE CONCERN S2 S3	S4, S5			
TIDAL WETLANDS (2)	7+ FUNCTIONS	5 FUNCTIONS	3 FUNCTIONS	LESS THAN 3 FUNCTIONS			
NONTIDAL WETLANDS (2)	7 + FUNCTIONS	5 FUNCTIONS	3 FUNCTIONS	LESS THAN 3 FUNCTIONS			
RIPARIAN HABITAT	PRISTINE	SOME DISTURBANC E	MODERATE LY DISTURBED	SUBSTANTIA LLY DISTURBED			

## Open Space Acquisitions

- Suggestions or opportunity brought forward for consideration
- Interagency Working Group
  - DNREC, Dept of Ag (Forest Service),
     DelDOT, Dept of Economic Development,
     Historical and Cultural Affairs
  - Review rating sheet
  - Recommend action to Council

## Delaware Wildlife Action Plan

- Completed in 2005
  - Coincided with initiative to update SRA maps
- Identifies > 450 Species of Greatest Conservation Need
- > 50 Habitats of Conservation Concern



## Building Blocks for Conserving Open Spaces & Natural Places

#### State Resource Areas (SRAs)

Open space lands valued for:

- Natural, cultural or geological significance
- Wildlife habitat
- Outdoor recreation
- Scenic beauty
- Conservation of water resources
- Buffering or connecting existing "open space investment areas"

## Building Blocks for Conserving Open Spaces & Natural Places

#### **Open Space Investment Areas**

Land purchased for permanent protection through acquisition or easement by Federal, State, County or local agencies and private non-profit groups:

- Wildlife areas and refuges
- Nature preserves
- Parks and other recreation areas
- Cultural, historic or archaeological sites

## How We Conserve Open Spaces & Natural Places

## Open Space and Natural Areas Advisory Councils...

- Review and recommend for adoption SRA and NA maps
- Recommend land for permanent protection or nature preserve dedication by State

#### DNREC...

- Produces SRA/NA maps
- Adopts maps upon recommendation of Councils
- Provides maps to Counties for use in comprehensive land use plans





## How the maps were created...

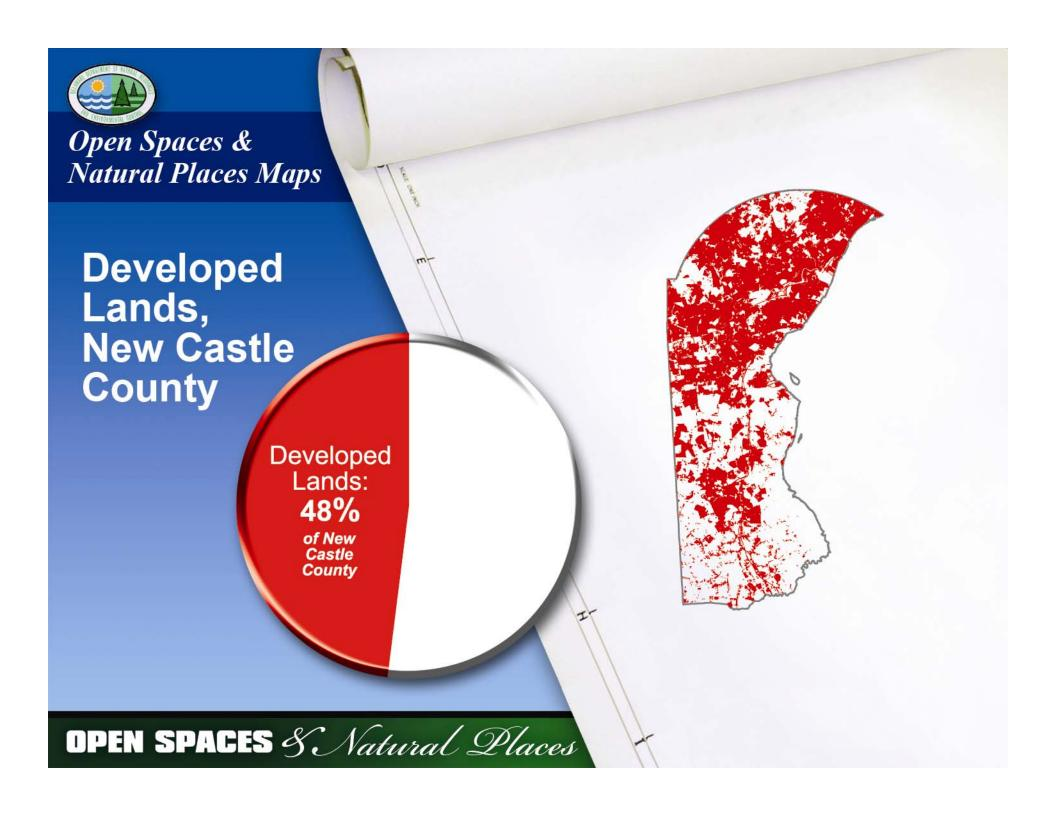
- Better technology since 1990
  - 2002 and 1937 aerial photography (2007 aerial available in 2008)
  - GPS location data
  - GIS mapping capabilities widespread

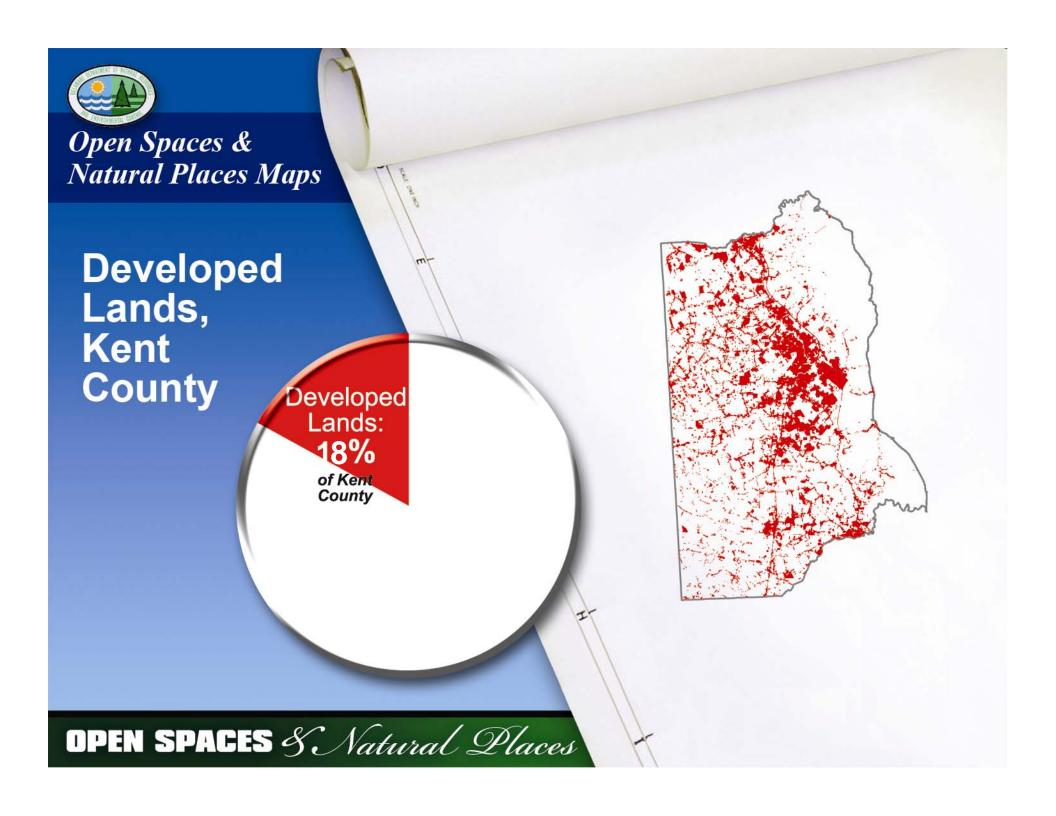
## How the maps were created...

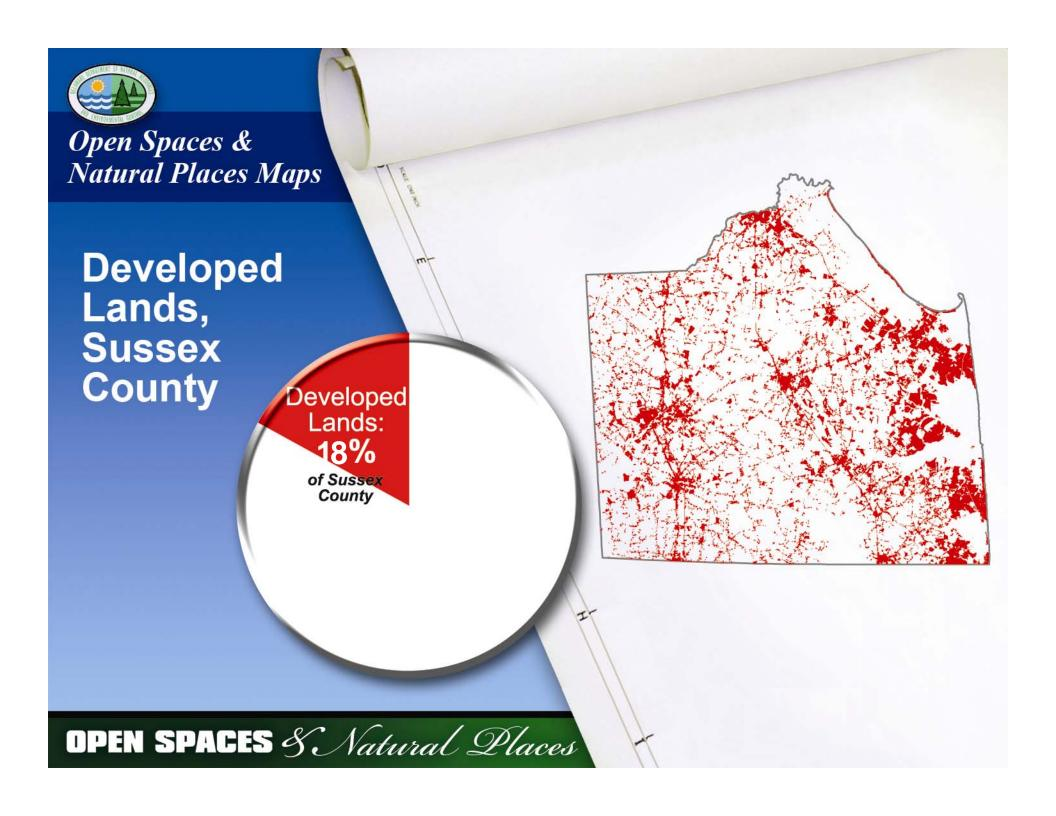
- Updated natural resource / landscape information
  - Existing Natural Areas, State Resource Areas, Green Infrastructure and Wildlife Action Plan maps
    - 250-acre minimum forest/wetland patch (2 counties)
    - 150-acre minimum forest/wetland patch (1 county)
    - Rare species locations
    - Natural community ground truthing
    - Forest quality assessment
  - Stream sampling data
  - Land use/land cover
  - Cultural resource information
  - Geologic information





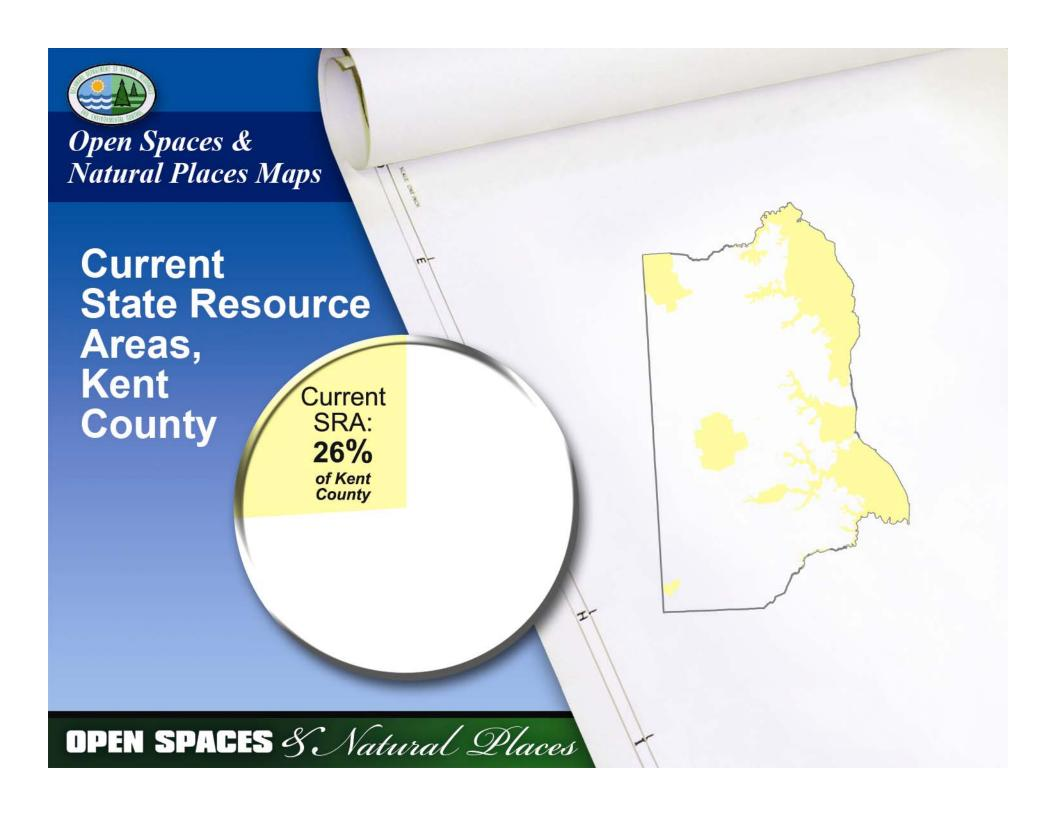


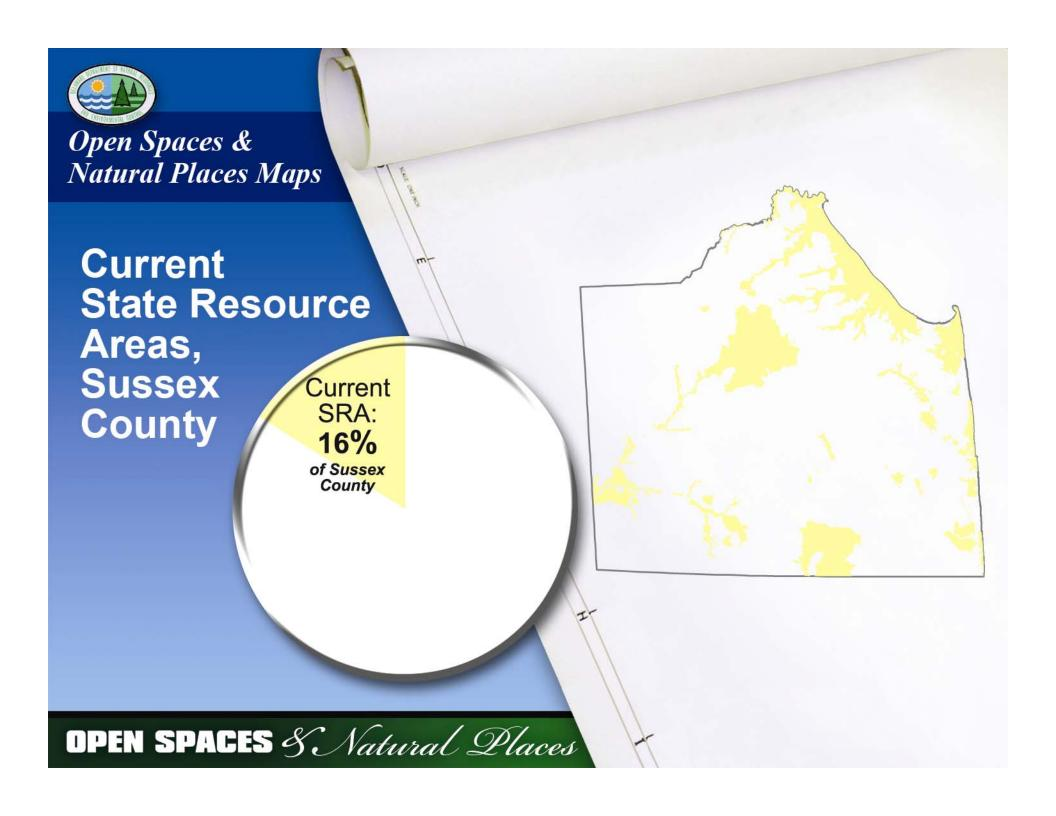










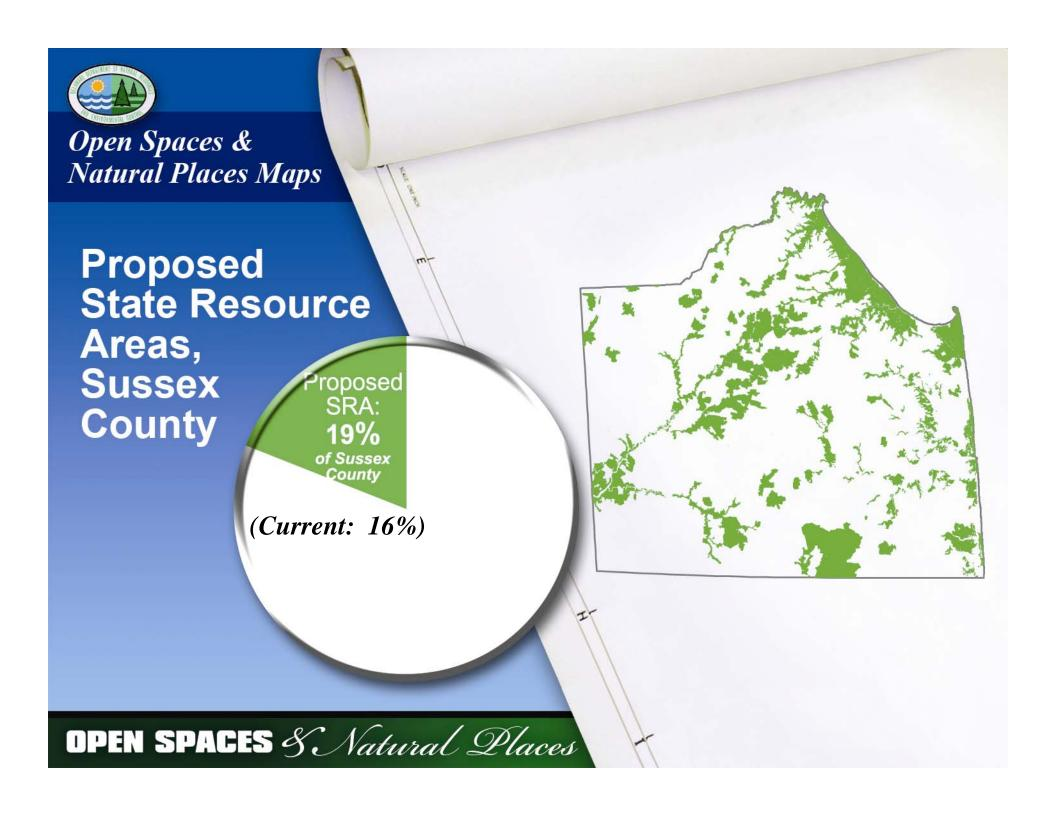






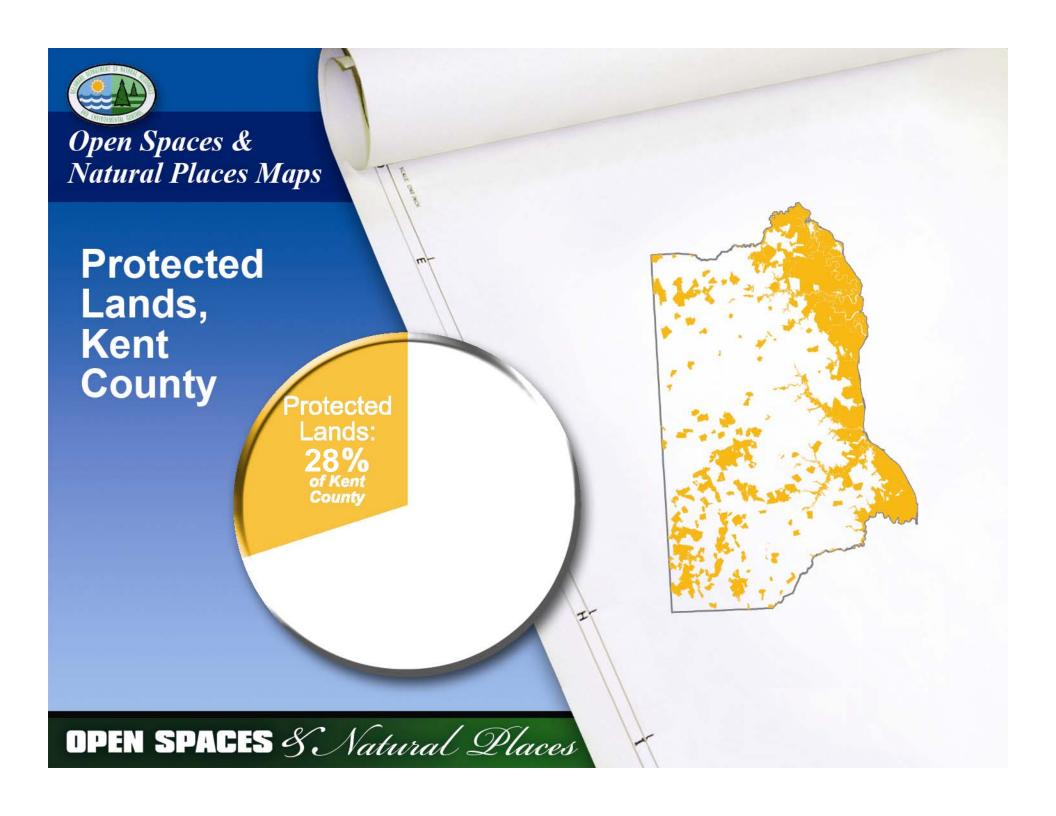


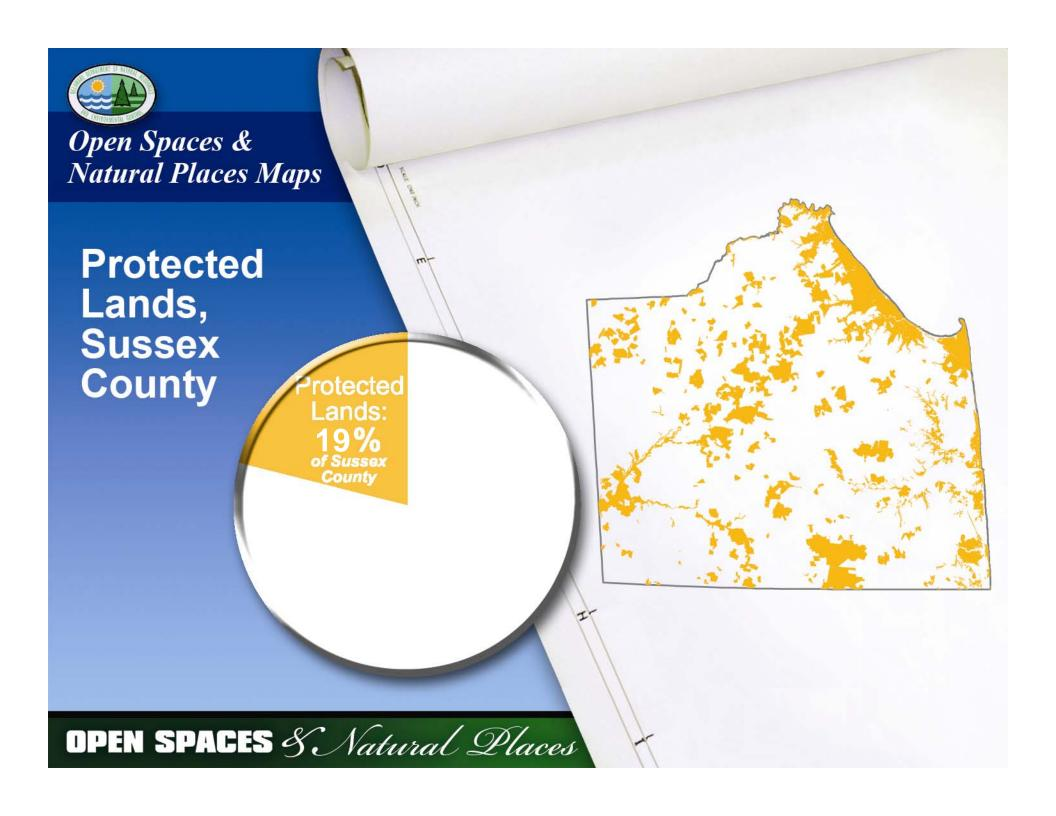


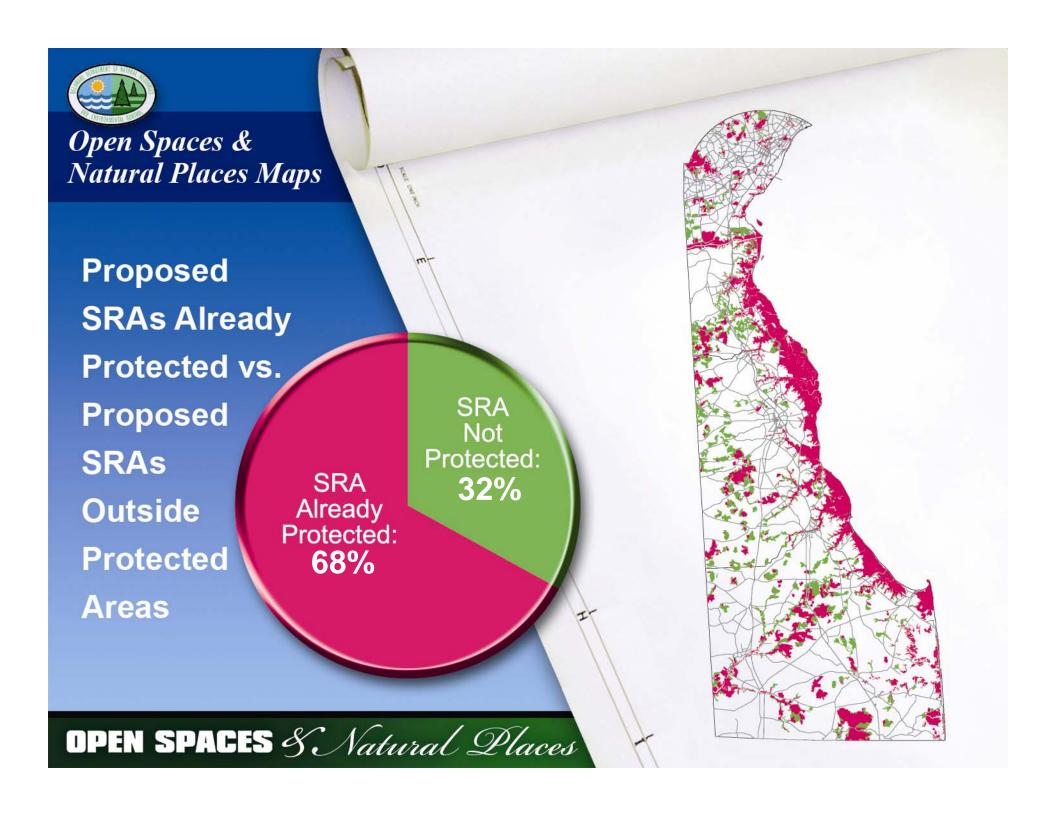


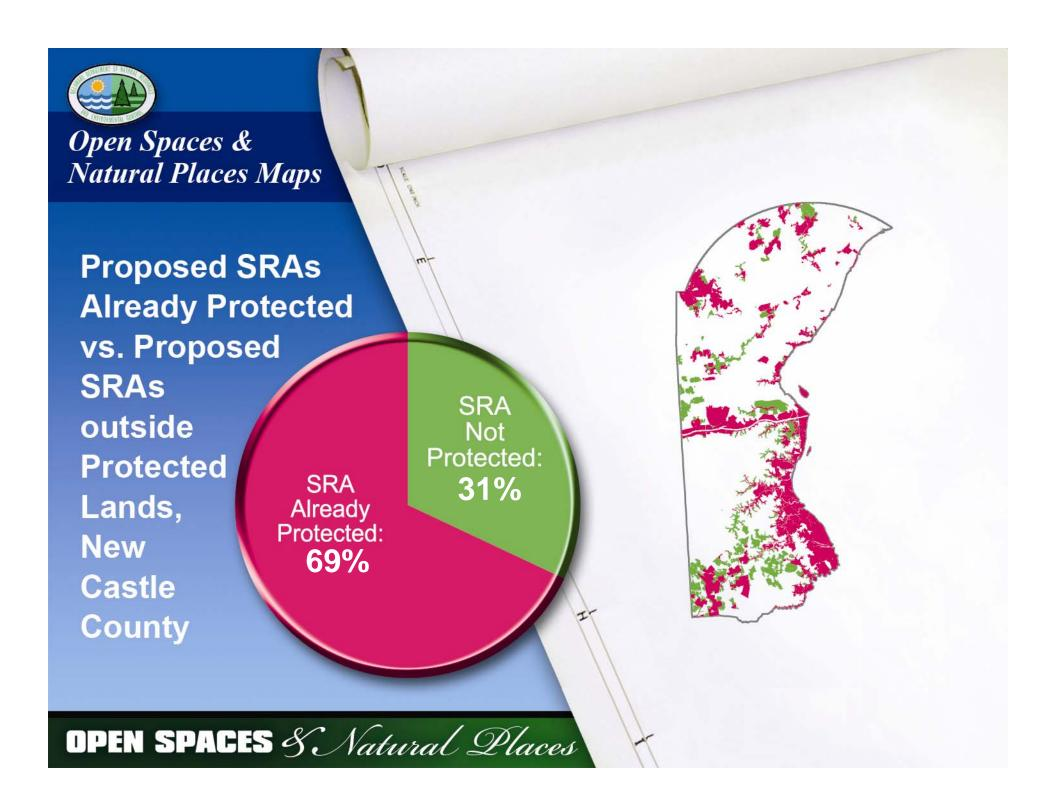




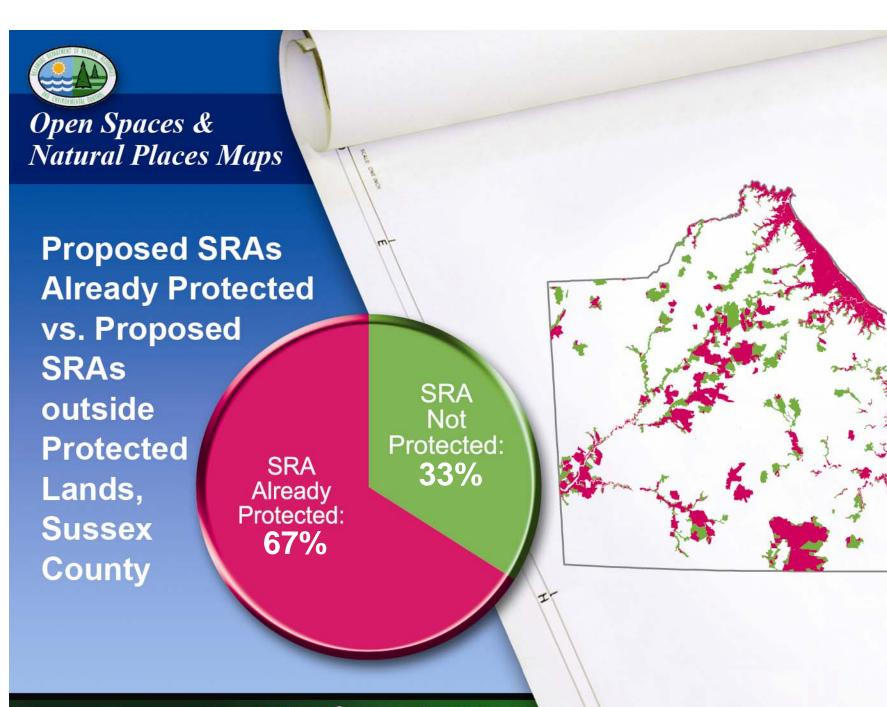










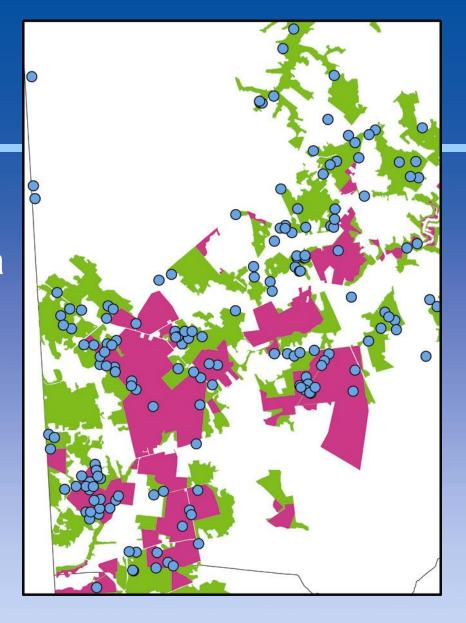


OPEN SPACES & Natural Places

### Detail Maps

**New Castle County: Blackbird Forest Area** 

- PROPOSED SRA
- PROTECTED SRA
- Rare SpeciesLocation

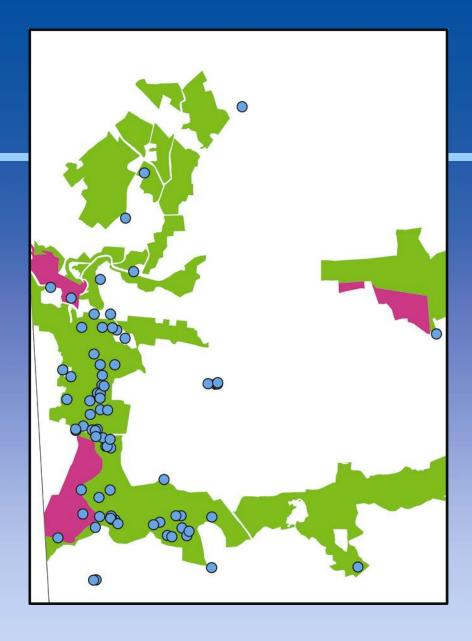




### Detail Maps

# **Kent County: Choptank River Area**

- PROPOSED SRA
- PROTECTED SRA
- Rare SpeciesLocation

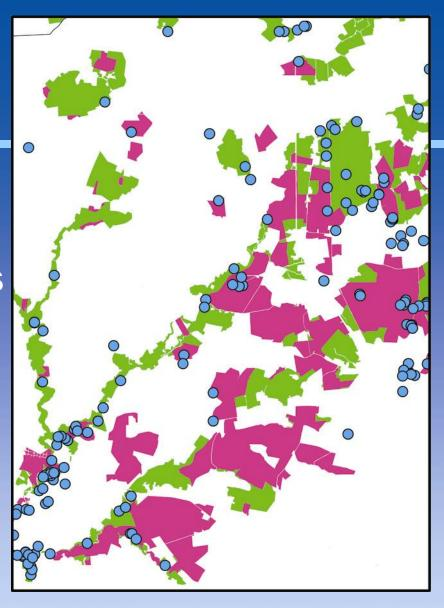




### Detail Maps

Sussex County:
Nanticoke River
Watershed Headwaters
Forests

- PROPOSED SRA
- PROTECTED SRA
- Rare SpeciesLocation









## Counties Play a Key Role

#### Counties are responsible for:


- Working with developers to design communities that fit with the local character and minimize the impact on open space lands
- Creating clear zoning laws, ordinances, specific environmental performance standards and design criteria

#### The Path Forward...

- Local Government Assistance
- County Comprehensive Plan
   Development and Review
- Landowner Assistance
- Improving the Integration of State and County Regulations and Standards
- Maintaining the Accuracy of the State Resource Area Delineations

## Delaware Landowner Incentive Programs

- DNREC Division of Fish and Wildlife
- DE Department of Agriculture
- Delaware Forest Service
- USDA Natural Resource Conservation Service
- U.S. Fish and Wildlife Service
- The Nature Conservancy
- National Wild Turkey Federation
- Ducks Unlimited Incorporated
- DNREC Division of Soil and Water Conservation
- County Conservation Districts





#### Schedule

- Public workshops in each county: April 25, 26, 27, 2006
- Public hearing on proposed maps: May 1, 2006;
- Open Space and Natural Areas Advisory Council provides recommendation on proposed maps to DNREC Secretary
- DNREC Secretary adopts maps and provides them to the counties: May 2006
- Final Comprehensive Plans due: New Castle-January 2007; Kent-March 2007; Sussex-October 2007
- Counties adopt ordinances based on SRA maps within 18 months of receiving maps

