Citizen Science and Technology: There's An App For That, and That...and That Too!

How Arizona Partners With Volunteers To Collect Observations On Waterbodies Using Survey123



Rik Gay, Watershed Improvement Unit Manager May, 2019





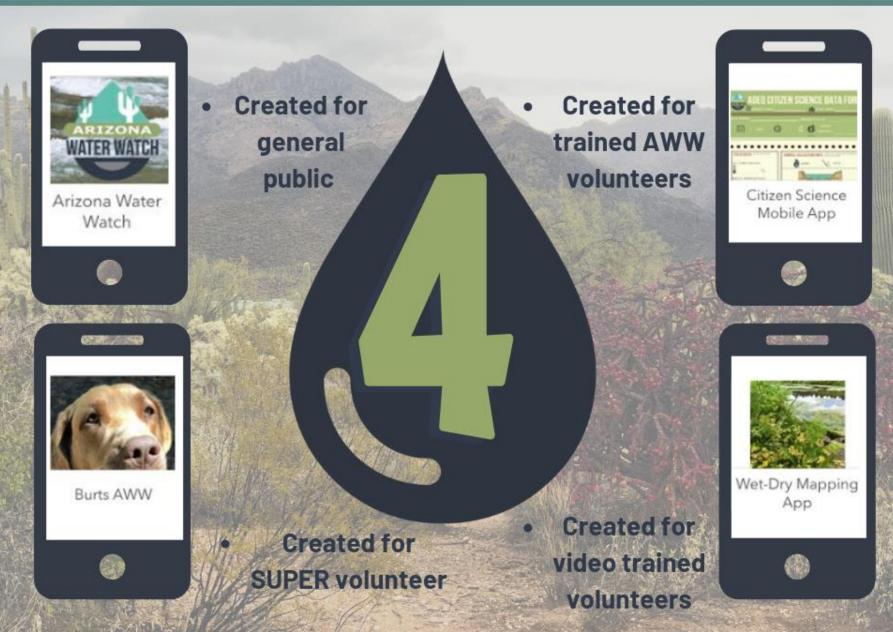
ADEQ MISSION

TO PROTECT AND ENHANCE PUBLIC HEALTH AND THE ENVIRONMENT






Arizona Water Watch Apps



Arizona Water Watch App

- Released in November 2017
- Uses Survey 123 platform
- Built in-house
- Takes ~ 3 minutes to complete
 - Yes/ No Questions
 - Photos
 - Comments






AWW App



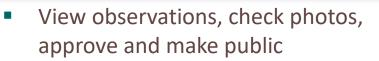
- Legal disclaimer before survey
- Geo-locates observation
- Deep dives into Questions if "Yes"
- Notifies HAB's coordinator if algal bloom
- Complaint form button
- Picture submittal







Internal View



 GIS flow regime maps updated annually based on results

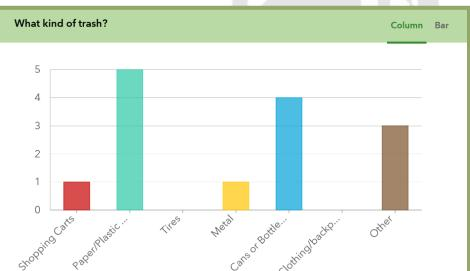
▼

My Surveys

Help

Automatic data analysis

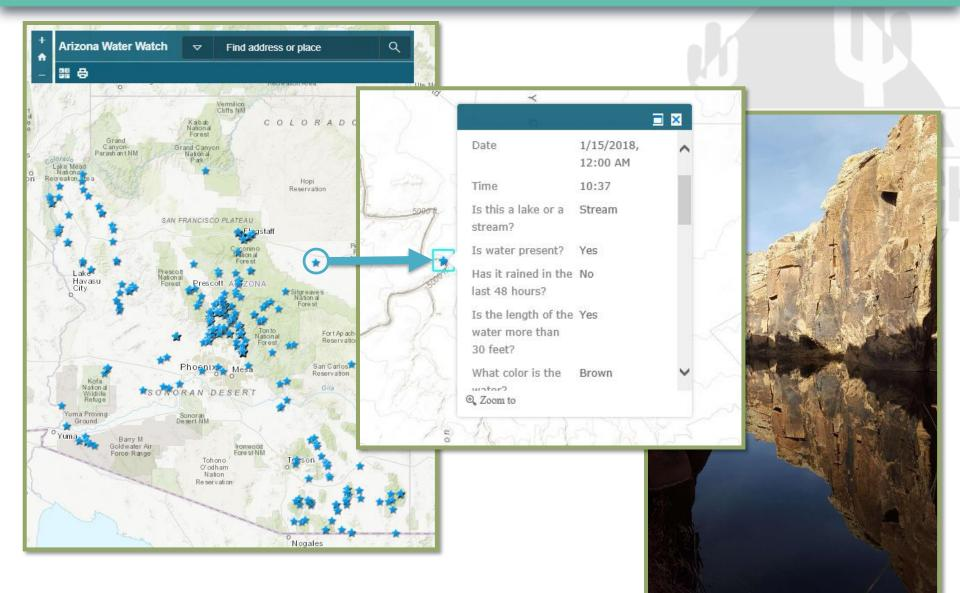
Survey123 for ArcGIS



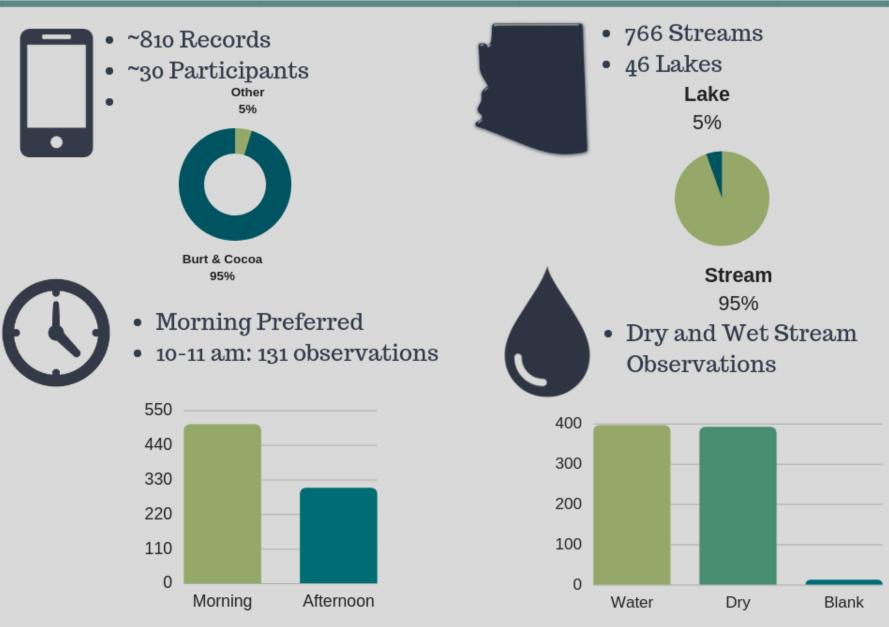
Arizona Water Watch					Catts	astic Thes	Netal Other Other Other			
	≡ C 🗰 11/16/	17 - 5/9/18	Report (Beta) 👻 Expe	ort 🗸 Open in Map Vi	ev Shopping Cats	et Pt	carsorb cloth	inglot		
•	surveyPoint (Features: 63, Selected: 0)									
	End	Your name	Your email	Would you like to join our email list?	Date	Time	Latitude	Longitude	Ho O	
								5	^	
	Apr 11, 2018	Burt Eastburn	Burt1@cox.net	Yes	Apr 11, 2018	12:38	33.9616833333333	-111.689933333333	5	
	Apr 17, 2018	John O'Halloran	Jp.ohalloran@yahoo.co m	Yes	Apr 17, 2018	13:20	33.5723044473398	-109.959808312732	0	
	Apr 22, 2018	Meghan	Ms14@azdeq.gov	No	Apr 22, 2018	11:27	34.7754646998204	-112.046805102458	0	
	Apr 25, 2018	Jason Long	j.long@rwaa.info	Yes	Apr 25, 2018	21:00	32.862696164439	-111.679513265739	1,0	
	May 1, 2018	Jessica latzko	jl15@azdeq.gov	No	May 1, 2018	12:37	34.3280967878363	-112.37060404889	•	

Public View on ADEQ Website



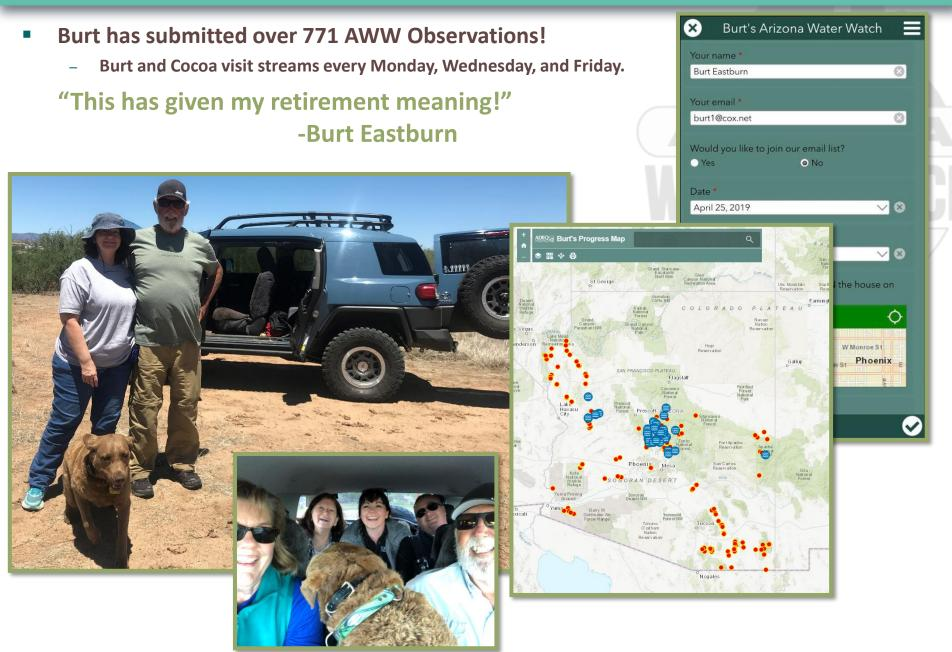


Arizona Water Watch App Stats



AWW Data Form App






AWW Data Form App

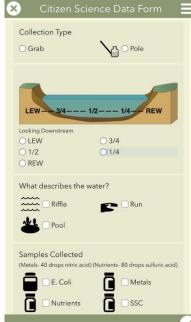
- Site ID Automatically
- **Calculates** Float

autopopulates

- Photos metadata labeled "upstream, downstream"
- Pre-calibration and Post check of Equipment submitted with data
- Microvideo Lessons are embedded into the app
- Data formats to proper template for WQDB upload!









Select "Collect Water Quality Data"



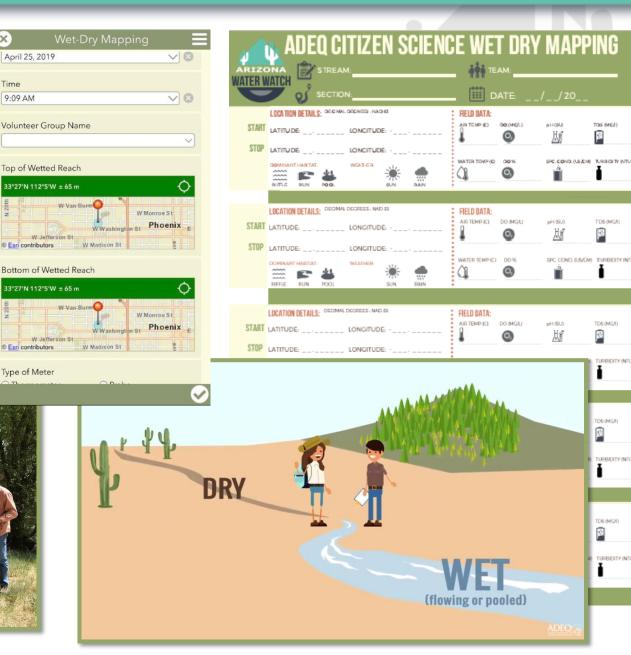


Wet Dry Mapping App

X

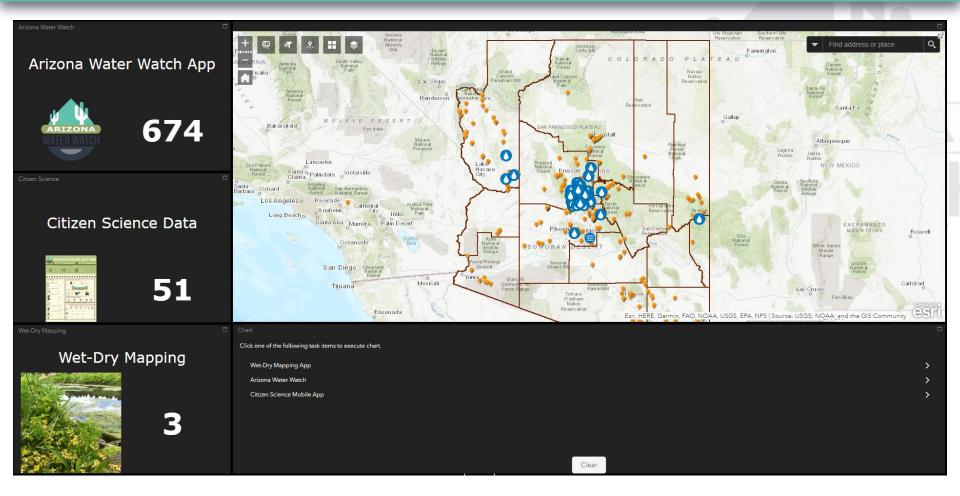


- Aww App not the right tool
- Mark top of reach and bottom of reach
- Micro-Video Cartoon Lesson Embedded
- Photos labeled
- Coming soon are segments!



Dashboard

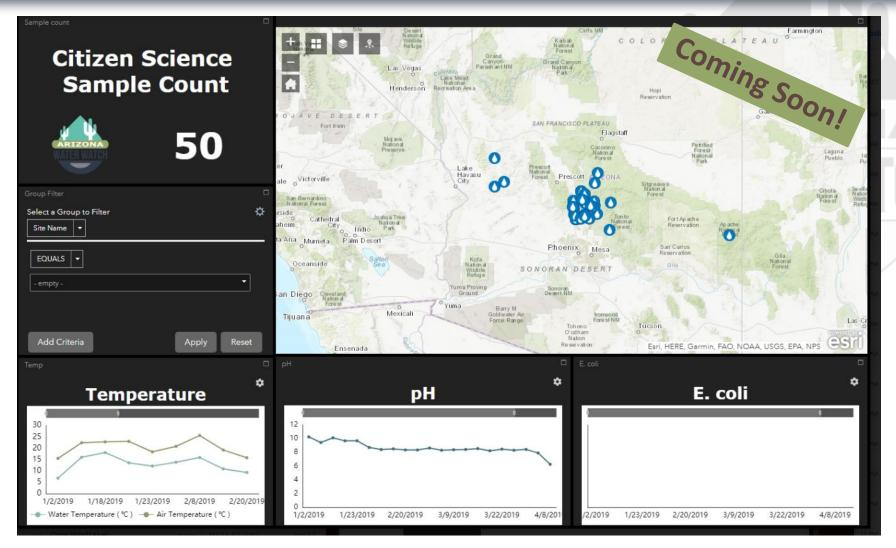




- Data in real time
- Email sent when citizen science data form entered
- Easily filtered and metrics updated

Individual Volunteer Group Dashboard





- Can access their own data and see trends over time
- See their contributions in real time
- Volunteers can download their data

Equation For Success





- Think outside the box!
- Leverage technology
- Ask questions and look for help on GIS forums
- Build off others!
 - We will share our app coding, data forms, ideas, etc.!



Questions?



Arizona Water Watch Website:

http://www.azdeq.gov/programs/azww





Meghan Smart

Citizen Science Coordinator 602-771-4506 Smart.meghan@azdeq.gov

Rik Gay

Watershed Improvement Unit Manager 602-771-8787 rick gay.richard@azdeq.gov