

How's My Waterway : Introduction

Telling the Water Story

Purpose

Provide the public with usable, meaningful information

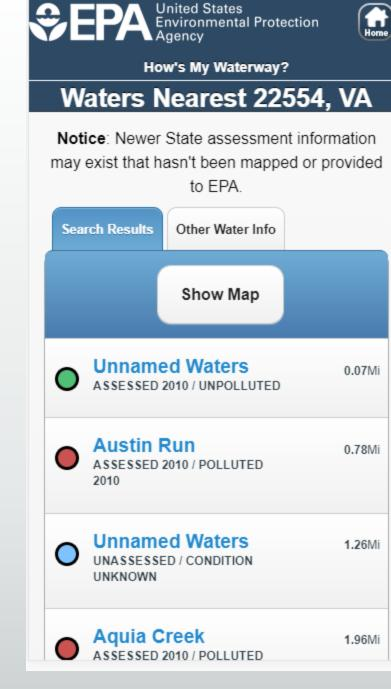
Communicate progress states, tribes, and EPA are making towards restoring or protecting water quality

Engage the public in understanding impacts on water and issues related to water



Some Building Blocks: How's My Waterway 1.0

- "Mobile First" Design
- Simple nontechnical language

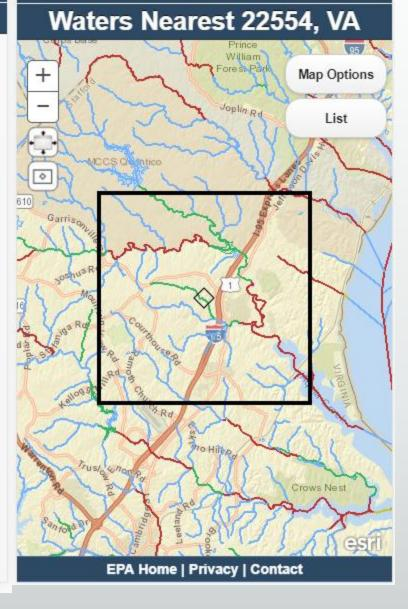




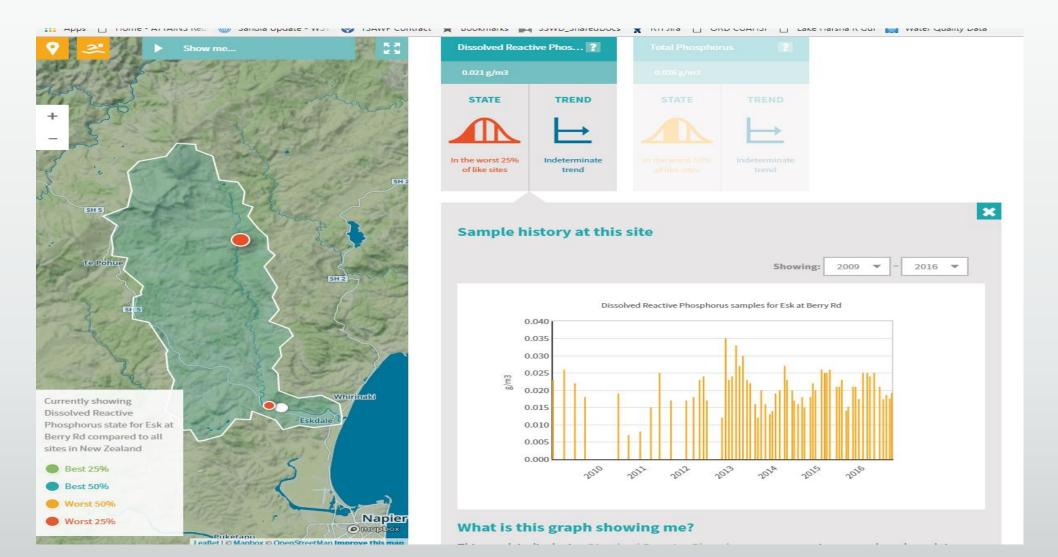
United States Environmental Protection



How's My Waterway?



Other Influences: LAWA – New Zealand



Design Concepts

- All information is based on a service
- Tell the story at multiple levels (National, State, County, Local)
- Integrate data across systems
- Allow for in-depth stories in addition to interactive content

 Community
Overview

 Overview

 Drinking Water
How is my community's
drinking water?

 Recreation
How can I stay healthy
fishing & swimming?

 Recreation
How can I stay healthy
fishing & swimming?

 Ecological Life
How does our water
impact ecological life?

 Potential Issues
What puts clean water at

Detect Is the water being tested?

Restore What is being done to restore our water?

risk?

Protect How can I help?

Community

Water Connects us. Thanks to the Clean Water Act, the EPA, states, tribes, volunteer groups, and organizations work together to monitor water quality. This information is shared with the states and the EPA to help protect and restore our Nations Waters.

Your Waters: What We Know

The outline on the map shows your local sub-watershed or HUC 12.



- ✓ fish, shellfish and wildlife
 ✓ fishing, swimming and boating
- ✓ agricultural use
- ✓ industrial use

mar

Show waterbodies on

map



drinking water

Hide Full Legend

Goodlettsville Joelton ĥ Madison Nashville Belle Meade Forest Hil Brentwood Nolensville

